

# **INITIAL RECEIPT**

**United States Department of the Interior**  
**Bureau of Land Management**  
 DIV OF LANDS, MINRLS & ENERGY  
 ONE N CENTRAL AVE  
 PHOENIX, AZ 85004 -4427  
 Phone: 602-417-9200

Receipt	
No:	4806122

<b>Transaction #:</b> 4933547	
<b>Date of Transaction:</b> 09/18/2020	
<b>CUSTOMER:</b>	
ORO GOLCONDA LLC 241 RIDGE ST STE 210 RENO,NV 89501-2056 US	

LINE #	QTY	DESCRIPTION	REMARKS	UNIT PRICE	TOTAL
1	48.00	LOCATABLE MINERALS / MINING CLAIMS- NEW,UNADJUD, ONE OR MORE AUTH NOS / NEW MINING CLAIM PROCESSING FEE <b>CASES:</b> AMC461115/\$20.00, AMC461116/ \$20.00, AMC461117/\$20.00, AMC461118/\$20.00, AMC461119/\$20.00, AMC461120/\$20.00, AMC461121/\$20.00, AMC461122/\$20.00, AMC461123/\$20.00, AMC461124/\$20.00, AMC461125/\$20.00, AMC461126/\$20.00, AMC461127/\$20.00, AMC461128/\$20.00, AMC461129/\$20.00, AMC461130/\$20.00, AMC461131/\$20.00, AMC461132/\$20.00, AMC461133/\$20.00, AMC461134/\$20.00, AMC461135/\$20.00, AMC461136/\$20.00, AMC461137/\$20.00, AMC461138/\$20.00, AMC461139/\$20.00, AMC461140/\$20.00, AMC461141/\$20.00, AMC461142/\$20.00, AMC461143/\$20.00, AMC461144/\$20.00, AMC461145/\$20.00, AMC461146/\$20.00, AMC461147/\$20.00, AMC461148/\$20.00, AMC461149/\$20.00, AMC461150/\$20.00, AMC461151/\$20.00, AMC461152/\$20.00, AMC461153/\$20.00, AMC461154/\$20.00, AMC461155/\$20.00, AMC461156/\$20.00, AMC461157/\$20.00, AMC461158/\$20.00, AMC461159/\$20.00, AMC461160/\$20.00, AMC461161/\$20.00, AMC461162/\$20.00		- n/a -	960.00
2	48.00	LOCATABLE MINERALS / MINING CLAIMS- NEW,UNADJUD, ONE OR MORE AUTH NOS /		- n/a -	1920.00

ENTERED  
SEP 28 2020  
 BY: *[Signature]*  
SCANNED

		<p>NEW MINING CLAIMS LOCATION FEE  <b>CASES:</b> AMC461115/\$40.00, AMC461116/                  \$40.00, AMC461117/\$40.00, AMC461118/\$40.00,                  AMC461119/\$40.00, AMC461120/\$40.00,                  AMC461121/\$40.00, AMC461122/\$40.00,                  AMC461123/\$40.00, AMC461124/\$40.00,                  AMC461125/\$40.00, AMC461126/\$40.00,                  AMC461127/\$40.00, AMC461128/\$40.00,                  AMC461129/\$40.00, AMC461130/\$40.00,                  AMC461131/\$40.00, AMC461132/\$40.00,                  AMC461133/\$40.00, AMC461134/\$40.00,                  AMC461135/\$40.00, AMC461136/\$40.00,                  AMC461137/\$40.00, AMC461138/\$40.00,                  AMC461139/\$40.00, AMC461140/\$40.00,                  AMC461141/\$40.00, AMC461142/\$40.00,                  AMC461143/\$40.00, AMC461144/\$40.00,                  AMC461145/\$40.00, AMC461146/\$40.00,                  AMC461147/\$40.00, AMC461148/\$40.00,                  AMC461149/\$40.00, AMC461150/\$40.00,                  AMC461151/\$40.00, AMC461152/\$40.00,                  AMC461153/\$40.00, AMC461154/\$40.00,                  AMC461155/\$40.00, AMC461156/\$40.00,                  AMC461157/\$40.00, AMC461158/\$40.00,                  AMC461159/\$40.00, AMC461160/\$40.00,                  AMC461161/\$40.00, AMC461162/\$40.00</p>			
<p>3</p>	<p>48.00</p>	<p>LOCATABLE MINERALS / MINING CLAIMS-                  NEW, UNADJUD, ONE OR MORE AUTH NOS /                  NEW MINING CLAIMS MAINTENANCE FEE  <b>CASES:</b> AMC461115/\$165.00, AMC461116/                  \$165.00, AMC461117/\$165.00, AMC461118/                  \$165.00, AMC461119/\$165.00, AMC461120/                  \$165.00, AMC461121/\$165.00, AMC461122/                  \$165.00, AMC461123/\$165.00, AMC461124/                  \$165.00, AMC461125/\$165.00, AMC461126/                  \$165.00, AMC461127/\$165.00, AMC461128/                  \$165.00, AMC461129/\$165.00, AMC461130/                  \$165.00, AMC461131/\$165.00, AMC461132/                  \$165.00, AMC461133/\$165.00, AMC461134/                  \$165.00, AMC461135/\$165.00, AMC461136/                  \$165.00, AMC461137/\$165.00, AMC461138/                  \$165.00, AMC461139/\$165.00, AMC461140/                  \$165.00, AMC461141/\$165.00, AMC461142/                  \$165.00, AMC461143/\$165.00, AMC461144/                  \$165.00, AMC461145/\$165.00, AMC461146/                  \$165.00, AMC461147/\$165.00, AMC461148/                  \$165.00, AMC461149/\$165.00, AMC461150/                  \$165.00, AMC461151/\$165.00, AMC461152/                  \$165.00, AMC461153/\$165.00, AMC461154/                  \$165.00, AMC461155/\$165.00, AMC461156/</p>		<p>- n/a -</p>	<p>7920.00</p>

1505 11 53

		\$165.00, AMC461157/\$165.00, AMC461158/ \$165.00, AMC461159/\$165.00, AMC461160/ \$165.00, AMC461161/\$165.00, AMC461162/ \$165.00			
4	1.00	LOCATABLE MINERALS / MINING CLAIMS- NOT NEW-UNADJUD, ONE AUTH NO. ONLY / MINING CLAIM MONEY RECEIVED CASES: AMC461115/\$7920.00	ADDITIONAL PLACER FEES	- n/a -	7920.00
<b>TOTAL:</b>					<b>\$18,720.00</b>

PAYMENT INFORMATION			
1	AMOUNT:	18720.00	POSTMARKED: N/A
	TYPE:	CHECK	RECEIVED: 09/17/2020
	CHECK NO:	5115	
	NAME:	ERWIN, THOMAS P BOX 40817 RENO NV 89504 US	

REMARKS

This receipt was generated by the automated BLM Collections and Billing System and is a paper representation of a portion of the official electronic record contained therein.

# **CORRESPONDENCE**

# **TRANSFERS**

**MAINTENANCE FEES**  
**WAIVERS**  
**POL/NOI**

# **MISCELLANEOUS**

**ERWIN THOMPSON FAILLERS**

241 RIDGE STREET, SUITE 210  
POST OFFICE BOX 40817  
RENO, NEVADA 89501

TELEPHONE: (775) 786-9494  
FACSIMILE: (775) 786-1180  
erwin@renolaw.com  
www.renolaw.com

THOMAS P. ERWIN  
FRANK W. THOMPSON  
JEFF N. FAILLERS

September 15, 2020

Bureau of Land Management  
Arizona State Office  
1 North Central Ave #800  
Phoenix, Arizona 85004

Re: TBM 1 to TBM 48 Unpatented Mining Claims

Ladies and Gentlemen:

Oro Golconda LLC has located the TBM 1 to TBM 48 unpatented mining claims. Enclosed for administration of the 48 mining claims are:

1. Two copies of the Notice of Location for each claim as recorded in the Office of the Mohave County Recorder.
2. Our check in the amount of \$18,720.00 for the following fees calculated per the information posted on the BLM web site, copy attached, as confirmed during my telephone call to your office today.

Processing fee	\$20
Location fee	\$40
Maintenance fee 2020	\$165
Maintenance fee 2021	\$165
<b>Total per claim</b>	<b>\$390</b>

**48 claims X \$390 = \$18,720.00**

Would you please file the Notices of Location, stamp the extra copies, and return the stamped copies and the payment receipt to our office using the enclosed Fedex envelope and shipping label. If it is not too inconvenient, would you please email the payment receipt to [erwin@renolaw.com](mailto:erwin@renolaw.com).

If you have any questions or comments, please contact me at your convenience. If any additional fees must be paid, please call me immediately and I will pay them by credit card.

Thank you.

Very truly yours,

*Thomas P. Erwin*  
Thomas P. Erwin

775 843 3136  
2020 SEP 17 A 7:57  
RECEIVED  
BLM AZ STATE OFFICE  
PHOENIX, ARIZONA

Enclosures

ARIZONA BLM 602 417 9528 NOT WORKING

## 6. Recording a New Mining Claim or Site

### County Recordation

The COL and map must be recorded in the local county office (clerk and recorder) where the claim /site is located.

The State of Colorado's deadline for recording a COL in the county clerk and recorder's office from the date the claim is located is 30 days if it's a placer claim, and 90 days if it's a lode claim.

PL BLM 091520 12:40 pm  
1- FINDER = OK  
2- MINERS = OK  
3- FEES

### BLM Recordation

The COL and map must be filed with the BLM Colorado State Office, Federal regulations state a mining claim or site must be filed along with the appropriate fees within 90 days from the date of location at the proper BLM State Office.

### BLM Fees

New mining claim locations submitted to this office without the proper fees will not be serialized and will be returned unrecorded pursuant to the technical final rule published in the Federal Register on July 1, 2019, 84 FR 31219.

The fees to file a new mining claim or site with the BLM Colorado State Office are:

- \$40 Location Fee (refundable)
- \$20 Processing Fee (nonrefundable)
- \$165 Maintenance Fee\*\* (per 20 acres for association placers, see below) (refundable)

Total Fees Required: \$225

\* \$165 = \$390.00 x 48 = 18,720

The fees are only refundable when a defect cannot be cured and results in a forfeiture of the mining claim such as failing to record within 90 days after you locate it or locating on lands withdrawn from mineral entry at the time you locate it.

### Fees for Association Placer Claims

A required \$165 maintenance fee for each 20 acres or portion thereof is due to locate an association placer mining claim as shown in the table below:

Acreage in the Claim	Maintenance Fee Payment Due
<= 20 acres	\$165.00
> 20 acres and <= 40 acres	\$330.00

PHOENIX, ARIZONA

2020 SEP 17 A 7:51

RECEIVED  
BLM AZ STATE OFFICE

**LOCATION NOTICES  
AMENDMENTS  
STATUS SHEET  
GEO REPORT/MTP**

# MINING CLAIM STATUS REPORT - Assessment Year 2020

Data Entered: 9/28/2020

MTP Checked By: ROL  
 GEO Checked By: ROL

LEAD SERIAL NUMBER: AMC 461115 thru AMC 461162

**NUMBER OF CLAIMS & TYPE:**

**CHARGES:**

48 LODE  
 \_\_\_\_\_ PLACER  
 \_\_\_\_\_ ASSOCIATION PLACER  
 \_\_\_\_\_ MILL SITE  
 \_\_\_\_\_ TUNNEL SITE

Processing Fee @ \$20 = \$ 960  
 Location Fee @ \$40 = \$ 1920  
 Maintenance Fee @ \$165 = \$ 7920  
 Add'l Maint Fee for Assoc Placer = \$ ~~4920~~  
**SUBTOTAL** \$ \_\_\_\_\_  
 Other Fees \$ Maint 2021  
 Other Fees \$ 7,920  
**TOTAL** \$ 18,720

TOTAL ACREAGE: \_\_\_\_\_ Per Claim  
 (Placer Only)

NUMBER OF LOCATORS: \_\_\_\_\_

DOCUMENTS RECEIVED VIA: Over-the-Counter [ ] Mail  **TIMELY FILED:** Yes  No [ ]

LEGAL DESCRIPTION: T 23N R 17W SEC \_\_\_\_\_  
 T 22N R 17W SEC 5-8  
 T \_\_\_\_\_ R \_\_\_\_\_ SEC \_\_\_\_\_  
 T \_\_\_\_\_ R \_\_\_\_\_ SEC \_\_\_\_\_  
 T \_\_\_\_\_ R \_\_\_\_\_ SEC \_\_\_\_\_

BLM [ ] FOREST SERVICE [ ] \_\_\_\_\_ SUBJ TO PL 359: Yes [ ] No [ ]  
 WILDERNESS AREA [ ] \_\_\_\_\_

SPLIT ESTATE: N/A [ ] SX [ ] PX [ ] OTHER [ ] \_\_\_\_\_  
 SRHA [ ] Was proper Notice filed if located on SHRA Land? Yes [ ] No [ ]

**RECONVEYED MINERALS ON BLM LAND REQUIRE OPENING ORDER FROM 1944 TO 1993:**

Open to Entry On \_\_\_\_\_ N/A [ ]

COMMENTS/STATUS: VOID [ ] PARTIALLY VOID [ ] PVT MINERALS [ ] WITHDRAWN LANDS [ ]  
 OTHER [ ] \_\_\_\_\_

[ ] Claimant acknowledges that portions of the following claim(s) site(s) may be void or voidable.

Printed Name of Claimant \_\_\_\_\_ Signature of Claimant \_\_\_\_\_

\*\*\*\*\*FINAL ADJUDICATION\*\*\*\*\*

DATE \_\_\_\_\_ INITIALS \_\_\_\_\_

AMC461115

# FEE# 2020052518

OFFICIAL RECORDS OF MOHAVE COUNTY  
KRISTI BLAIR, COUNTY RECORDER  
09/15/2020 09:08 AM Fee \$30.00  
PAGE: 1 of 2

## LOCATION NOTICE FOR LODE MINING CLAIM

NOTICE IS HEREBY GIVEN that the TBM 1 lode mining claim has been located by Oro Golconda LLC, a Nevada limited liability company whose mailing address is 241 Ridge Street, Suite 210, Reno, Nevada 89501.

The general course of this claim is North-South and it is situated in Mohave County, Arizona.

This claim is 1,500 feet in length and 600 feet in width. 20.66 total claim acreage. This claim runs from the location monument on which this location notice is posted on the centerline of the claim approximately 65 feet in a north direction to the north end line and 1,435 feet in a south direction to the south end line.

This claim is marked by six monuments, one at each corner and one at the center of each end line of the claim.

The location monument on which this notice is posted is situated within Section 31, Township 23N, Range 17W, Gila Salt River Base and Meridian, Arizona and this claim encompasses portions of the following quarter section(s), section(s), Township(s) and Range(s) SW ¼ Sec. 31 T23N R17W; NW ¼ Sec. 6 T22N R17W Gila Salt River Base and Meridian, Arizona.

The locality of this claim with reference to some natural object or permanent monument and additional information (if any) concerning its locality are as follows: Location Monument is located 6,338 feet at a bearing of 200 degrees from the intersection of Sections 29, 30, 31 and 32 T23N R17W Gila Salt River Base and Meridian, Arizona. The above information is shown on the attached map.


The notice of location was posted on the claim and the claim was located on June 20, 2020.

Dated September 10, 2020

Oro Golconda LLC, Locator



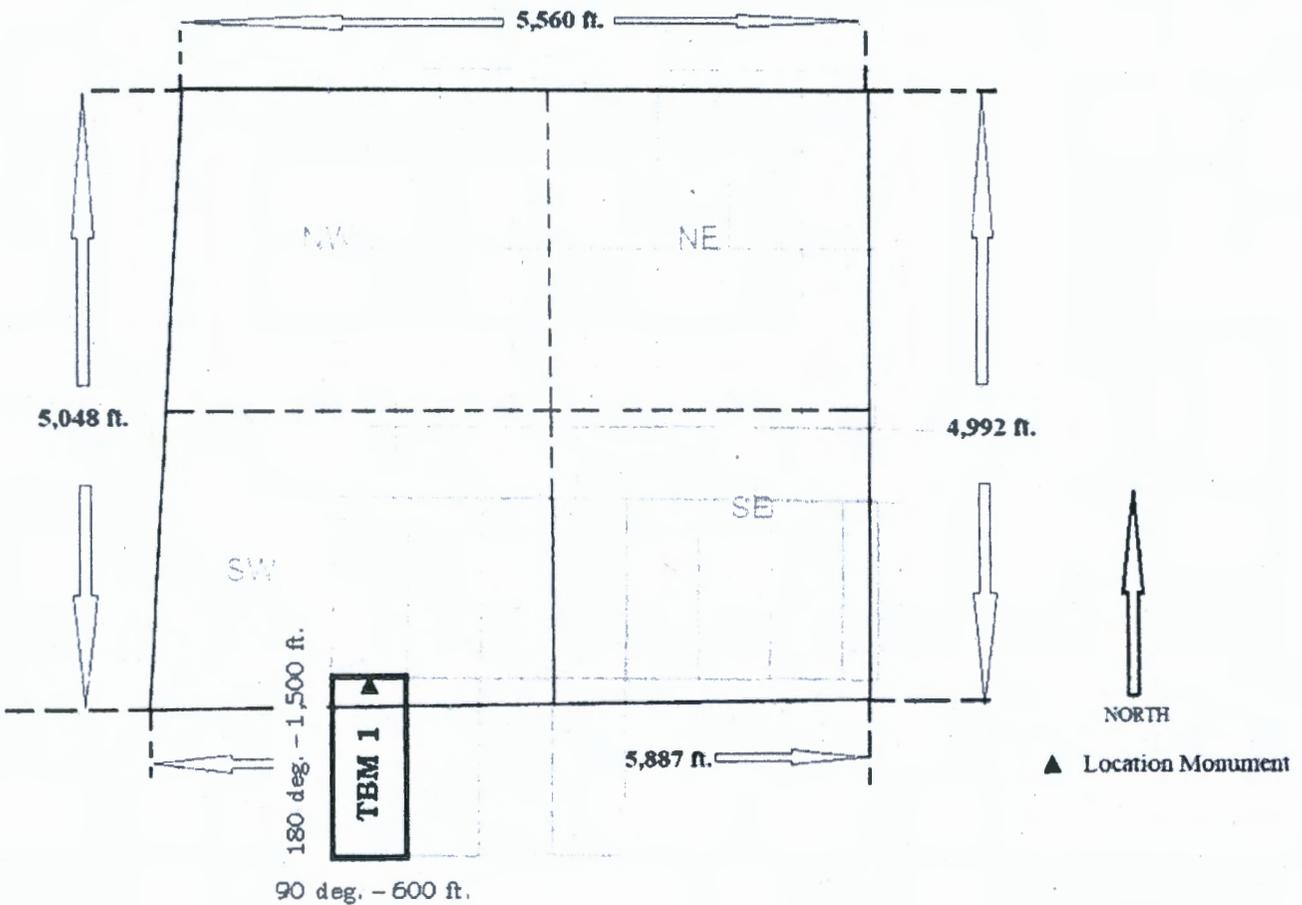
By Danny Sims, Agent for Locator  
3511 Camino del Rio South, Suite 403, San Diego, CA 92108



AMC461115

Mining Claim Map

Lode(x) Placer ( ) Millsite ( )



Scale: 1 inch = 1,500 feet

AMC 461115

1. The above map depicts the TBM 1 mining claim, which is located in Section (s) SW ¼ Sec. 31 T23N R17W; NW ¼ Sec. 6 T22N R17W, Gila and Salt River Base and Meridian, Mohave County, Arizona. Total claim acreage 20.66
2. The type of corner and location monuments used are as follows: 2 inch x 2 inch x 5 foot wood posts.
3. The bearings and distances in azimuth degrees and feet between claim corners are depicted on the map.

RECEIVED  
 STATE OFFICE  
 20 SEP 17 A 7:57  
 HOENX ARIZONA

# FEE# 2020052517

OFFICIAL RECORDS OF MOHAVE COUNTY  
KRISTI BLAIR, COUNTY RECORDER  
09/15/2020 09:07 AM Fee \$30.00  
PAGE: 1 of 2

## LOCATION NOTICE FOR LODE MINING CLAIM

NOTICE IS HEREBY GIVEN that the TBM 2 lode mining claim has been located by Oro Golconda LLC, a Nevada limited liability company whose mailing address is 241 Ridge Street, Suite 210, Reno, Nevada 89501.

The general course of this claim is North-South and it is situated in Mohave County, Arizona.

This claim is 1,500 feet in length and 600 feet in width. 20.66 total claim acreage. This claim runs from the location monument on which this location notice is posted on the centerline of the claim approximately 210 feet in a north direction to the north end line and 1,385 feet in a south direction to the south end line.

This claim is marked by six monuments, one at each corner and one at the center of each end line of the claim.

The location monument on which this notice is posted is situated within Section 31, Township 23N, Range 17W, Gila Salt River Base and Meridian, Arizona and this claim encompasses portions of the following quarter section(s), section(s), Township(s) and Range(s) SW ¼ Sec. 31 T23N R17W, NW ¼ and NE ¼ Sec. 6 T22N R17W Gila Salt River Base and Meridian, Arizona.

The locality of this claim with reference to some natural object or permanent monument and additional information (if any) concerning its locality are as follows: Location Monument is located 6.160 feet at a bearing of 215 degrees from the intersection of Sections 29, 30, 31 and 32 T23N R17W Gila Salt River Base and Meridian, Arizona. The above information is shown on the attached map.


The notice of location was posted on the claim and the claim was located on June 23, 2020.

Dated September 13, 2020

Oro Golconda LLC, Locator



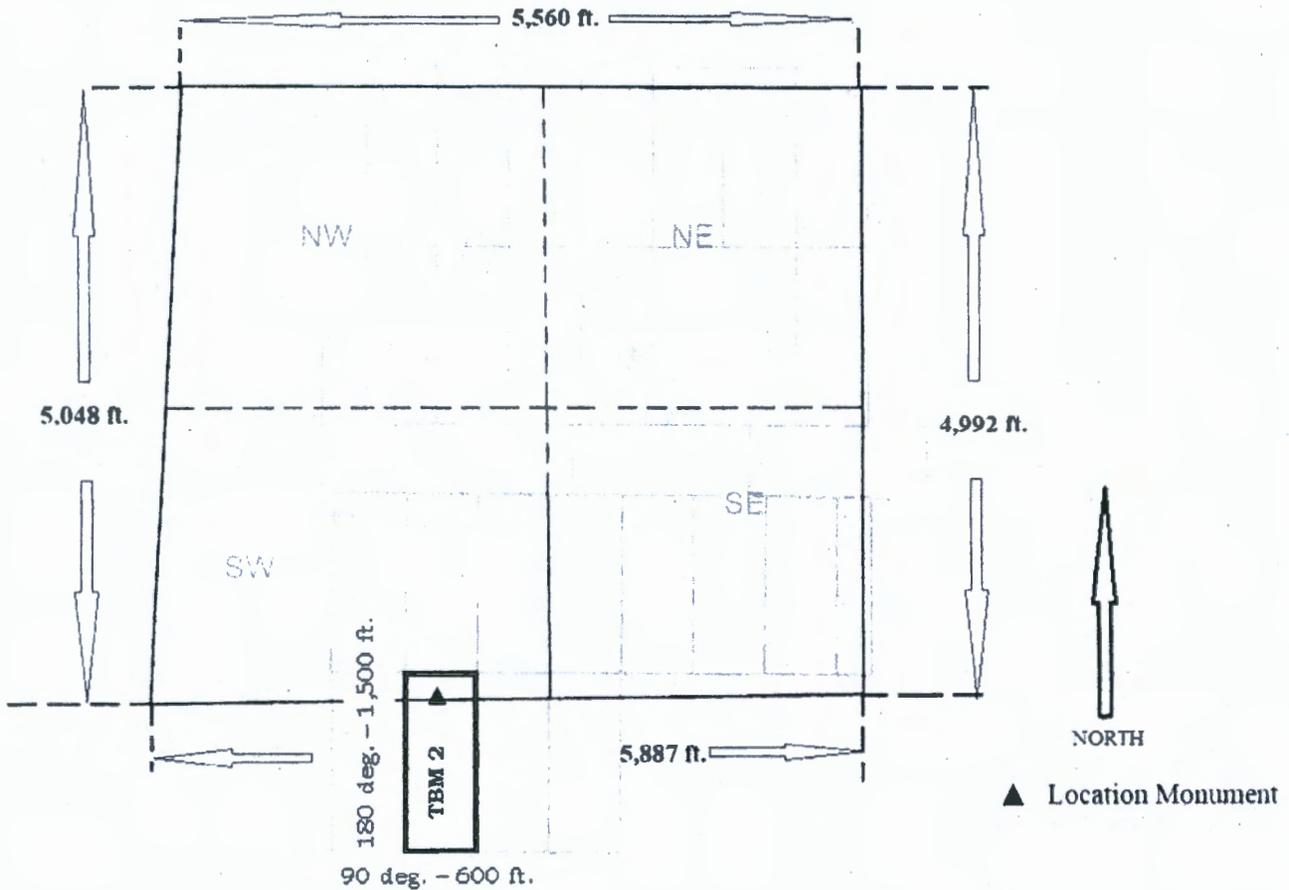
By Danny Sims, Agent for Locator  
3511 Camino del Rio South, Suite 403, San Diego, CA 92108



AMC 4611161

Mining Claim Map

Lode(x) Placer ( ) Millsite ( )



AMC 461116

Scale: 1 inch = 1,500 feet

1. The above map depicts the TBM 2 mining claim, which is located in Section (s) SW ¼ Sec. 31 T23N R17W; NW ¼ and NE ¼ Sec. 6 T22N R17W, Gila and Salt River Base and Meridian, Mohave County, Arizona. Total claim acreage 20.66
2. The type of corner and location monuments used are as follows: 2 inch x 2 inch x 5 foot wood posts.
3. The bearings and distances in azimuth degrees and feet between claim corners are depicted on the map.

RECEIVED  
BLM AZ STATE OFFICE  
2020 SEP 17 A 7:57  
PHOENIX, ARIZONA

# FEE# 2020052516

OFFICIAL RECORDS OF MOHAVE COUNTY  
KRISTI BLAIR, COUNTY RECORDER  
09/15/2020 09:07 AM Fee \$30.00  
PAGE: 1 of 2

## LOCATION NOTICE FOR LODE MINING CLAIM

NOTICE IS HEREBY GIVEN that the TBM 3 lode mining claim has been located by Oro Golconda LLC, a Nevada limited liability company whose mailing address is 241 Ridge Street, Suite 210, Reno, Nevada 89501.

The general course of this claim is North-South and it is situated in Mohave County, Arizona.

This claim is 1,500 feet in length and 600 feet in width. 20.66 total claim acreage. This claim runs from the location monument on which this location notice is posted on the centerline of the claim approximately 425 feet in a north direction to the north end line and 1,075 feet in a south direction to the south end line.

This claim is marked by six monuments, one at each corner and one at the center of each end line of the claim.

The location monument on which this notice is posted is situated within Section 6, Township 22N, Range 17W, Gila Salt River Base and Meridian, Arizona and this claim encompasses portions of the following quarter section(s), section(s), Township(s) and Range(s) SW ¼ Sec. 31 T23N R17W; NE ¼ Sec. 6 T22N R17W Gila Salt River Base and Meridian, Arizona.

The locality of this claim with reference to some natural object or permanent monument and additional information (if any) concerning its locality are as follows: Location Monument is located 6,170 feet at a bearing of 333 degrees from the intersection of Sections 5, 6, 7 and 8 T22N R17W Gila Salt River Base and Meridian, Arizona. The above information is shown on the attached map.


The notice of location was posted on the claim and the claim was located on June 23, 2020.

Dated September 13, 2020

Oro Golconda LLC, Locator



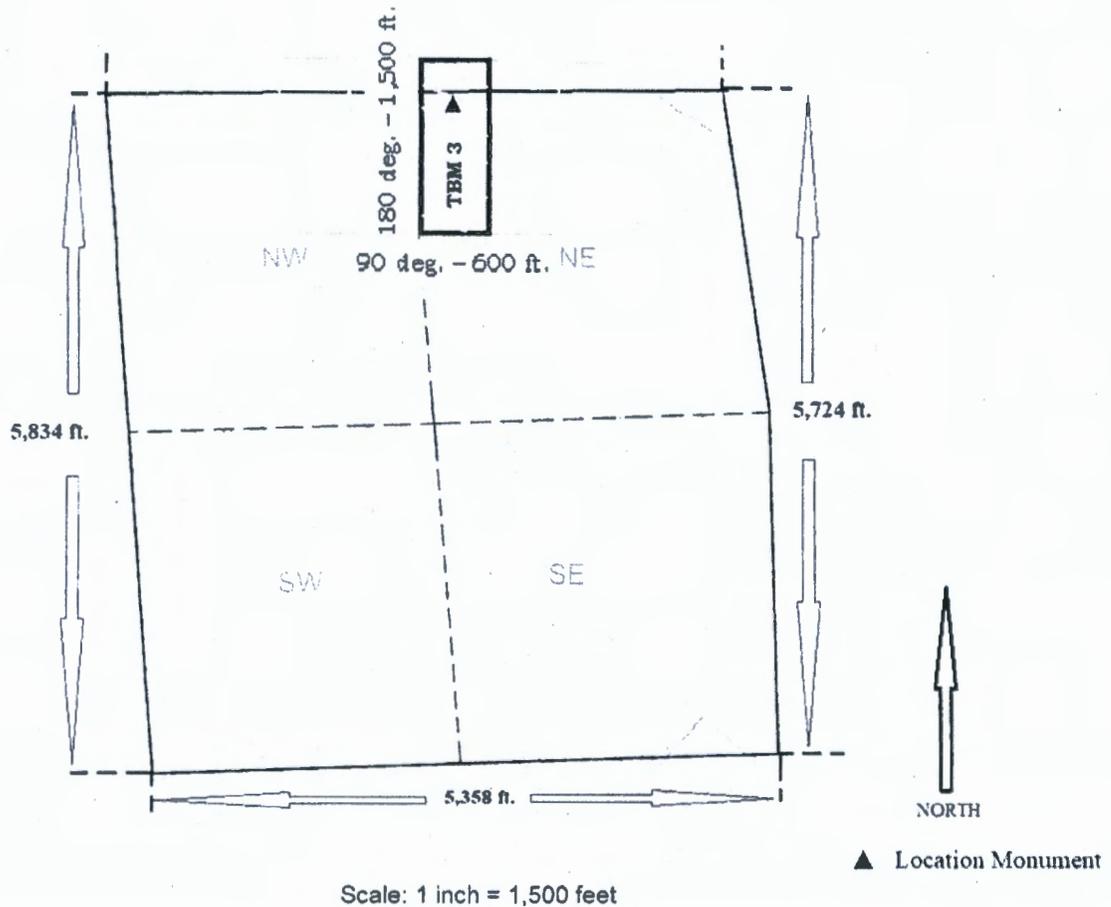
By Danny Sims, Agent for Locator  
3511 Camino del Rio South, Suite 403, San Diego, CA 92108



AMC461117

Mining Claim Map

Lode(x) Placer ( ) Millsite ( )



ANCU61117.

1. The above map depicts the TBM 3 mining claim, which is located in Section (s) SW ¼ Sec. 31 T23N R17W; NE ¼ Sec. 6 T22N R17W, Gila and Salt River Base and Meridian, Mohave County, Arizona. Total claim acreage 20.66
2. The type of corner and location monuments used are as follows: 2 inch x 2 inch x 5 foot wood posts.
3. The bearings and distances in azimuth degrees and feet between claim corners are depicted on the map.

RECEIVED  
 PHOENIX, ARIZONA  
 2020 SEP 17 A 7:51  
 PLM AZ STATE OFFICE

**FEE# 2020052515**

OFFICIAL RECORDS OF MOHAVE COUNTY  
KRISTI BLAIR, COUNTY RECORDER  
09/15/2020 09:06 AM Fee \$30.00  
PAGE: 1 of 2

**LOCATION NOTICE FOR LODE MINING CLAIM**

NOTICE IS HEREBY GIVEN that the TBM 4 lode mining claim has been located by Oro Golconda LLC, a Nevada limited liability company whose mailing address is 241 Ridge Street, Suite 210, Reno, Nevada 89501.

The general course of this claim is North-South and it is situated in

Mohave County, Arizona.

This claim is 1,500 feet in length and 600 feet in width. 20.66 total claim acreage. This claim runs from the location monument on which this location notice is posted on the centerline of the claim approximately 130 feet in a north direction to the north end line and 1,370 feet in a south direction to the south end line.

This claim is marked by six monuments, one at each corner and one at the center of each end line of the claim.

The location monument on which this notice is posted is situated within Section 31, Township 23N, Range 17W, Gila Salt River Base and Meridian, Arizona and this claim encompasses portions of the following quarter section(s), section(s), Township(s) and Range(s) SE ¼ Sec. 31 T23N R17W; NE ¼ Sec. 6 T22N R17W Gila Salt River Base and Meridian, Arizona.

The locality of this claim with reference to some natural object or permanent monument and additional information (if any) concerning its locality are as follows: Location Monument is located 5,468 feet at a bearing of 205 degrees from the intersection of Sections 29, 30, 31 and 32 T23N R17W Gila Salt River Base and Meridian, Arizona. The above information is shown on the attached map.

The notice of location was posted on the claim and the claim was located on June 24, 2020.

Dated September 13, 2020

Oro Golconda LLC, Locator



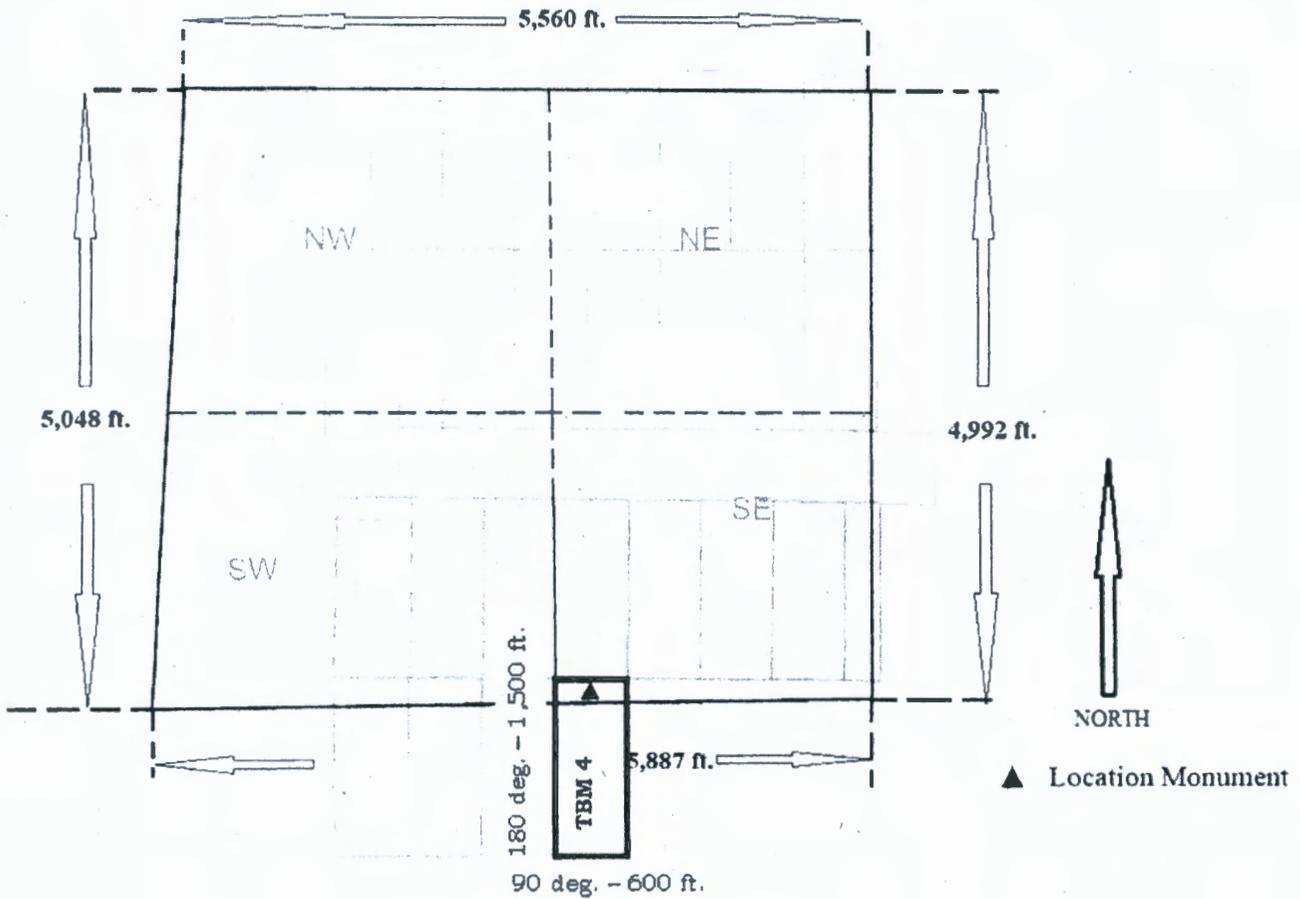
By Danny Sims, Agent for Locator  
3511 Camino del Rio South, Suite 403, San Diego, CA 92108

RECEIVED  
S.M.A. STATE OFFICE  
2020 SEP 17 A 7:58  
PHOENIX, ARIZONA

AMC461118

Mining Claim Map

Lode(x) Placer ( ) Millsite ( )



Scale: 1 inch = 1,500 feet

ANC 461118

1. The above map depicts the TBM 4 mining claim, which is located in Section (s) SE ¼ Sec. 31 T23N R17W; NE ¼ Sec. 6 T22N R17W, Gila and Salt River Base and Meridian, Mohave County, Arizona. Total claim acreage 20.66

2. The type of corner and location monuments used are as follows: 2 inch x 2 inch x 5 foot wood posts.

3. The bearings and distances in azimuth degrees and feet between claim corners are depicted on the map.

RECEIVED  
M AZ STATE OFFICE  
20 SEP 17 A 7:58  
MOENX ARIZONA

**FEE# 2020052514**

OFFICIAL RECORDS OF MOHAVE COUNTY  
KRISTI BLAIR, COUNTY RECORDER  
09/15/2020 09:05 AM Fee \$30.00  
PAGE: 1 of 2

**LOCATION NOTICE FOR LODE MINING CLAIM**

NOTICE IS HEREBY GIVEN that the TBM 5 lode mining claim has been located by Oro Golconda LLC, a Nevada limited liability company whose mailing address is 241 Ridge Street, Suite 210, Reno, Nevada 89501.

The general course of this claim is North-South and it is situated in Mohave County, Arizona.

This claim is 1,500 feet in length and 600 feet in width. 20.66 total claim acreage. This claim runs from the location monument on which this location notice is posted on the centerline of the claim approximately 1,050 feet in a north direction to the north end line and 450 feet in a south direction to the south end line.

This claim is marked by six monuments, one at each corner and one at the center of each end line of the claim.

The location monument on which this notice is posted is situated within Section 31, Township 23N, Range 17W, Gila Salt River Base and Meridian, Arizona and this claim encompasses portions of the following quarter section(s), section(s), Township(s) and Range(s) SW ¼ Sec. 31 T23N R17W Gila Salt River Base and Meridian, Arizona.

The locality of this claim with reference to some natural object or permanent monument and additional information (if any) concerning its locality are as follows: Location Monument is located 6,030 feet at a bearing of 223 degrees from the intersection of Sections 29, 30, 31 and 32 T23N R17W Gila Salt River Base and Meridian, Arizona. The above information is shown on the attached map.

The notice of location was posted on the claim and the claim was located on June 20, 2020.

Dated September 13, 2020

Oro Golconda LLC, Locator



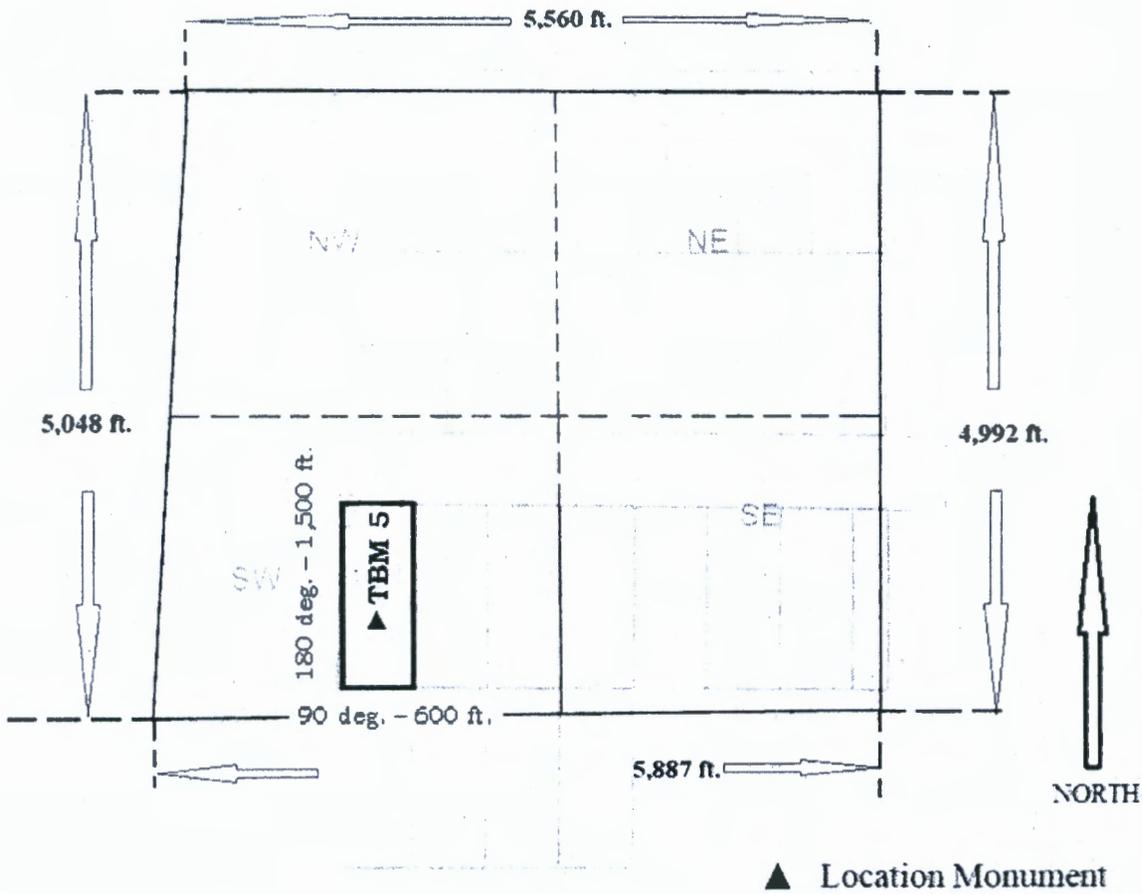
By Danny Sims, Agent for Locator  
3511 Camino del Rio South, Suite 403, San Diego, CA 92108

RECEIVED  
CLERK OF SUPERIOR COURT  
2020 SEP 17 A 7:58  
PHOENIX, ARIZONA

AMC46119

Mining Claim Map

Lode(x) Placer ( ) Millsite ( )



Scale: 1 inch = 1,500 feet

1. The above map depicts the TBM 5 mining claim, which is located in Section (s) 31, Township 23N, Range 17W, Gila and Salt River Base and Meridian, Mohave County, Arizona. Total claim acreage 20.66
2. The type of corner and location monuments used are as follows: 2 inch x 2 inch x 5 foot wood posts.
3. The bearings and distances in azimuth degrees and feet between claim corners are depicted on the map.

AMC461119

RECEIVED  
BIM Z STATE OFFICE  
2020 SEP 17 A 7:58  
PHOENIX, ARIZONA

**FEE# 2020052513**

OFFICIAL RECORDS OF MOHAVE COUNTY  
KRISTI BLAIR, COUNTY RECORDER  
09/15/2020 09:05 AM Fee \$30.00  
PAGE: 1 of 2

**LOCATION NOTICE FOR LODE MINING CLAIM**

NOTICE IS HEREBY GIVEN that the TBM 6 lode mining claim has been located by Oro Golconda LLC, a Nevada limited liability company whose mailing address is 241 Ridge Street, Suite 210, Reno, Nevada 89501.

The general course of this claim is North-South and it is situated in

Mohave County, Arizona.

This claim is 1,500 feet in length and 600 feet in width. 20.66 total claim acreage. This claim runs from the location monument on which this location notice is posted on the centerline of the claim approximately 825 feet in a north direction to the north end line and 675 feet in a south direction to the south end line.

This claim is marked by six monuments, one at each corner and one at the center of each end line of the claim.

The location monument on which this notice is posted is situated within Section 31, Township 23N, Range 17W, Gila Salt River Base and Meridian, Arizona and this claim encompasses portions of the following quarter section(s), section(s), Township(s) and Range(s) SW ¼ Sec. 31 T23N R17W Gila Salt River Base and Meridian, Arizona.

The locality of this claim with reference to some natural object or permanent monument and additional information (if any) concerning its locality are as follows: Location Monument is located 5,455 feet at a bearing of 220 degrees from the intersection of Sections 29, 30, 31 and 32 T23N R17W Gila Salt River Base and Meridian, Arizona. The above information is shown on the attached map.


The notice of location was posted on the claim and the claim was located on June 20, 2020.

Dated September 13, 2020

Oro Golconda LLC, Locator



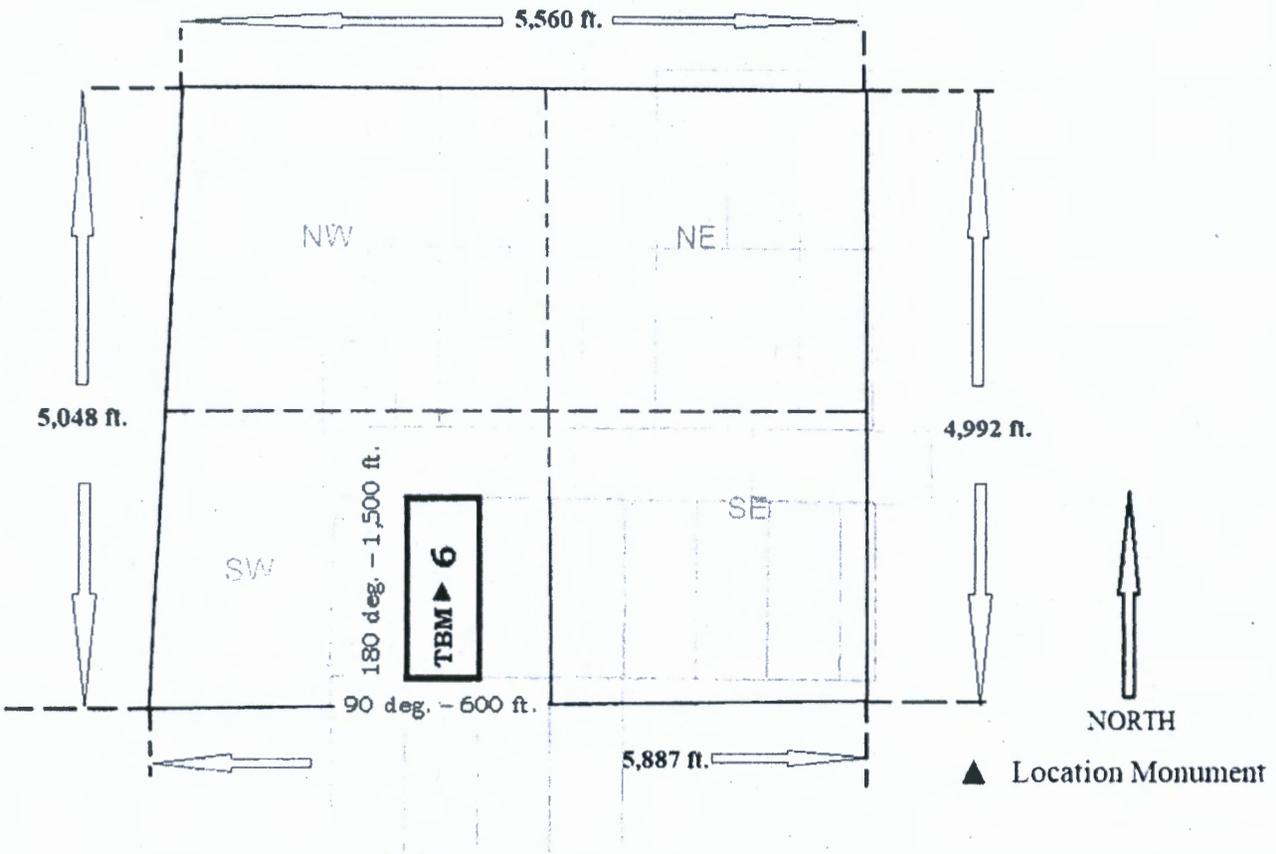
By Danny Sims, Agent for Locator  
3511 Camino del Rio South, Suite 403, San Diego, CA 92108



AMC461120

Mining Claim Map

Lode(x) Placer ( ) Millsite ( )



AMC461120

Scale: 1 inch = 1,500 feet

1. The above map depicts the TBM 6 mining claim, which is located in Section (s) 31, Township 23N, Range, 17W, Gila and Salt River Base and Meridian, Mohave County, Arizona. Total claim acreage 20.66
2. The type of corner and location monuments used are as follows: 2 inch x 2 inch x 5 foot wood posts.
3. The bearings and distances in azimuth degrees and feet between claim corners are depicted on the map.

RECEIVED  
BLM STATE OFFICE  
PHOENIX, ARIZONA  
2020 SEP 17 A 7:58


**FEE# 2020052512**

OFFICIAL RECORDS OF MOHAVE COUNTY  
KRISTI BLAIR, COUNTY RECORDER  
09/15/2020 09:04 AM Fee \$30.00  
PAGE: 1 of 2

**LOCATION NOTICE FOR LODE MINING CLAIM**

NOTICE IS HEREBY GIVEN that the TBM 7 lode mining claim has been located by Oro Golconda LLC, a Nevada limited liability company whose mailing address is 241 Ridge Street, Suite 210, Reno, Nevada 89501.

The general course of this claim is North-South and it is situated in Mohave County, Arizona.



This claim is 1,500 feet in length and 600 feet in width. 20.66 total claim acreage. This claim runs from the location monument on which this location notice is posted on the centerline of the claim approximately 150 feet in a north direction to the north end line and 1,350 feet in a south direction to the south end line.

This claim is marked by six monuments, one at each corner and one at the center of each end line of the claim.

The location monument on which this notice is posted is situated within Section 31, Township 23N, Range 17W, Gila Salt River Base and Meridian, Arizona and this claim encompasses portions of the following quarter section(s), section(s), Township(s) and Range(s) SW ¼ Sec. 31 T23N R17W Gila Salt River Base and Meridian, Arizona.

The locality of this claim with reference to some natural object or permanent monument and additional information (if any) concerning its locality are as follows: Location Monument is located 4,555 feet at a bearing of 220 degrees from the intersection of Sections 29, 30, 31 and 32 T23N R17W Gila Salt River Base and Meridian, Arizona. The above information is shown on the attached map.

The notice of location was posted on the claim and the claim was located on June 24, 2020.

Dated September 13, 2020

Oro Golconda LLC, Locator

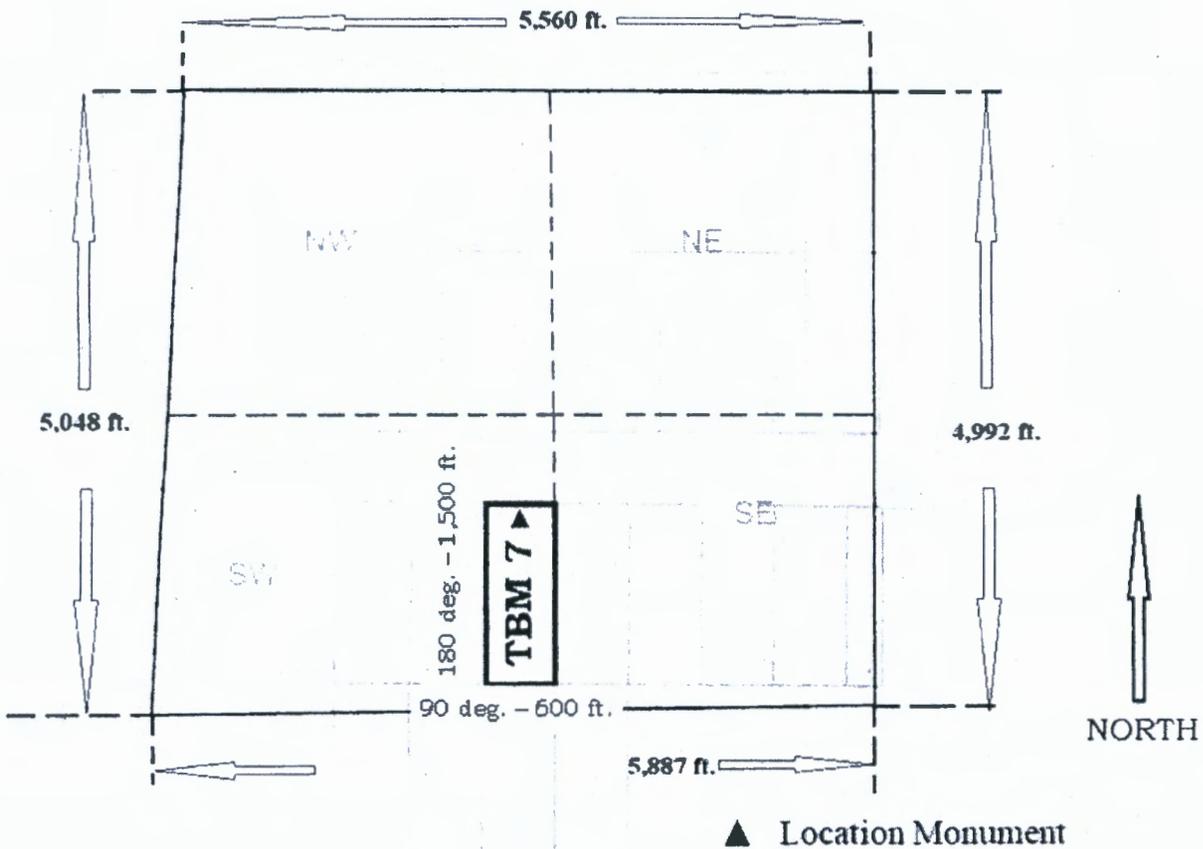
  
By Danny Sims, Agent for Locator

3511 Camino del Rio South, Suite 403, San Diego, CA 92108

AMC461121

Mining Claim Map

Lode(x) Placer ( ) Millsite ( )



AMC451121

Scale: 1 inch = 1,500 feet

1. The above map depicts the TBM 7 mining claim, which is located in Section (s) 31, Township 23N, Range 17W, Gila and Salt River Base and Meridian, Mohave County, Arizona. Total claim acreage 20.96
2. The type of corner and location monuments used are as follows: 2 inch x 2 inch x 5 foot wood posts.
3. The bearings and distances in azimuth degrees and feet between claim corners are depicted on the map.

RECEIVED  
BLM AZ STATE OFFICE  
2020 SEP 17 A 7:58  
MORONIX, ARIZONA

# FEE# 2020052511

OFFICIAL RECORDS OF MOHAVE COUNTY  
KRISTI BLAIR, COUNTY RECORDER  
09/15/2020 09:04 AM Fee \$30.00  
PAGE: 1 of 2

## LOCATION NOTICE FOR LODE MINING CLAIM

NOTICE IS HEREBY GIVEN that the TBM 8 lode mining claim has been located by Oro Golconda LLC, a Nevada limited liability company whose mailing address is 241 Ridge Street, Suite 210, Reno, Nevada 89501.

The general course of this claim is North-South and it is situated in Mohave County, Arizona.

This claim is 1,500 feet in length and 600 feet in width. 20.66 total claim acreage. This claim runs from the location monument on which this location notice is posted on the centerline of the claim approximately 660 feet in a north direction to the north end line and 840 feet in a south direction to the south end line.

This claim is marked by six monuments, one at each corner and one at the center of each end line of the claim.

The location monument on which this notice is posted is situated within Section 31, Township 23N, Range 17W, Gila Salt River Base and Meridian, Arizona and this claim encompasses portions of the following quarter section(s), section(s), Township(s) and Range(s) SE ¼ Sec. 31 T23N R17W Gila Salt River Base and Meridian, Arizona.

The locality of this claim with reference to some natural object or permanent monument and additional information (if any) concerning its locality are as follows: Location Monument is located 4,669 feet at a bearing of 210 degrees from the intersection of Sections 29, 30, 31 and 32 T23N R17W Gila Salt River Base and Meridian, Arizona. The above information is shown on the attached map.


The notice of location was posted on the claim and the claim was located on June 24, 2020.

Dated September 13, 2020

Oro Golconda LLC, Locator



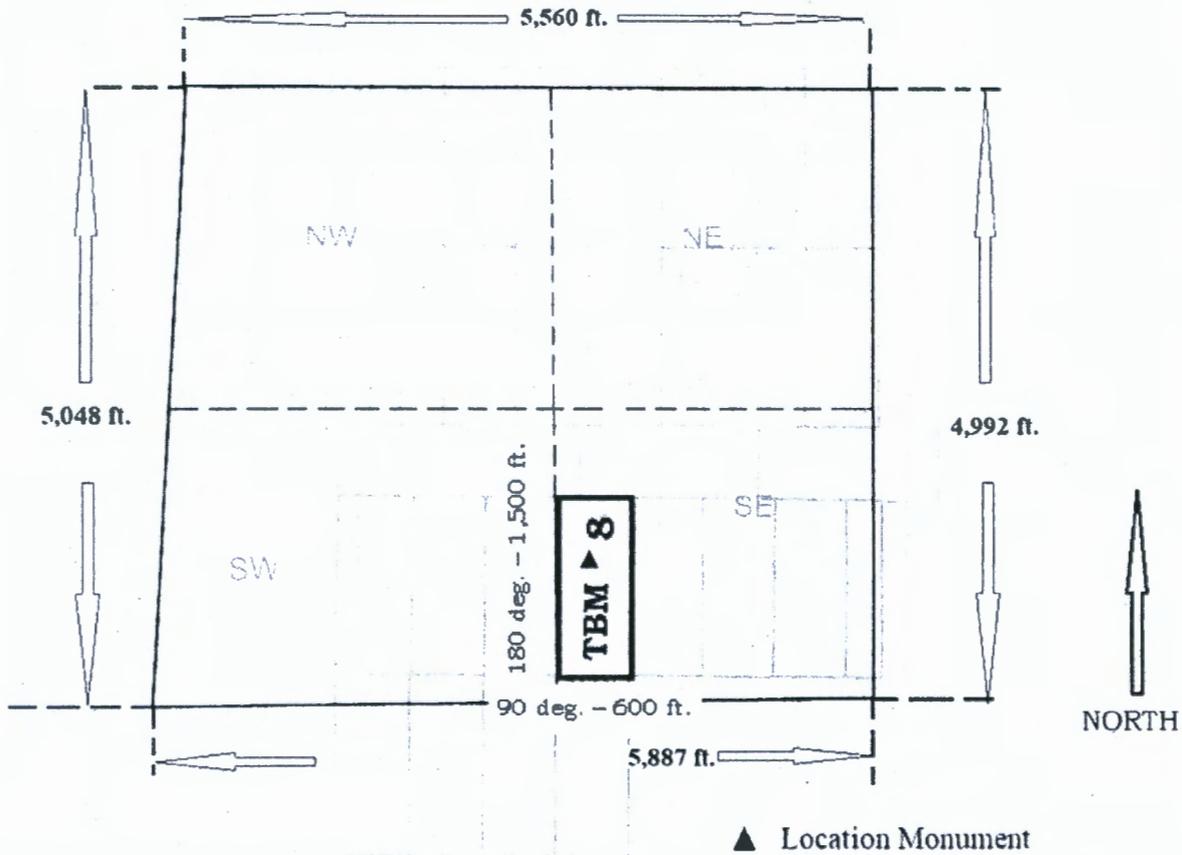
By Danny Sims, Agent for Locator  
3511 Camino del Rio South, Suite 403, San Diego, CA 92108



AMC461122

Mining Claim Map

Lode(x) Placer ( ) Millsite ( )



AMC461122

Scale: 1 inch = 1,500 feet

1. The above map depicts the TBM 8 mining claim, which is located in Section (s) 31, Township 23N, Range 17W, Gila and Salt River Base and Meridian, Mohave County, Arizona. Total claim acreage 20.66
2. The type of corner and location monuments used are as follows: 2 inch x 2 inch x 5 foot wood posts.
3. The bearings and distances in azimuth degrees and feet between claim corners are depicted on the map.

RECEIVED  
 BLM STATE OFFICE  
 PHOENIX, ARIZONA  
 2020 SEP 17 A 7:58

**FEE# 2020052510**

OFFICIAL RECORDS OF MOHAVE COUNTY  
KRISTI BLAIR, COUNTY RECORDER  
09/15/2020 09:04 AM Fee \$30.00  
PAGE: 1 of 2

**LOCATION NOTICE FOR LODE MINING CLAIM**

NOTICE IS HEREBY GIVEN that the TBM 9 lode mining claim has been located by Oro Golconda LLC, a Nevada limited liability company whose mailing address is 241 Ridge Street, Suite 210, Reno, Nevada 89501.

The general course of this claim is North-South and it is situated in Mohave County, Arizona.

This claim is 1,500 feet in length and 600 feet in width. 20.66 total claim acreage. This claim runs from the location monument on which this location notice is posted on the centerline of the claim approximately 200 feet in a north direction to the north end line and 1,300 feet in a south direction to the south end line.

This claim is marked by six monuments, one at each corner and one at the center of each end line of the claim.

The location monument on which this notice is posted is situated within Section 31, Township 23N, Range 17W, Gila Salt River Base and Meridian, Arizona and this claim encompasses portions of the following quarter section(s), section(s), Township(s) and Range(s) SE ¼ Sec. 31 T23N R17W Gila Salt River Base and Meridian, Arizona.

The locality of this claim with reference to some natural object or permanent monument and additional information (if any) concerning its locality are as follows: Location Monument is located 3,965 feet at a bearing of 206 degrees from the intersection of Sections 29, 30, 31 and 32 T23N R17W Gila Salt River Base and Meridian, Arizona. The above information is shown on the attached map.


The notice of location was posted on the claim and the claim was located on June 21, 2020.

Dated September 14, 2020

Oro Golconda LLC, Locator



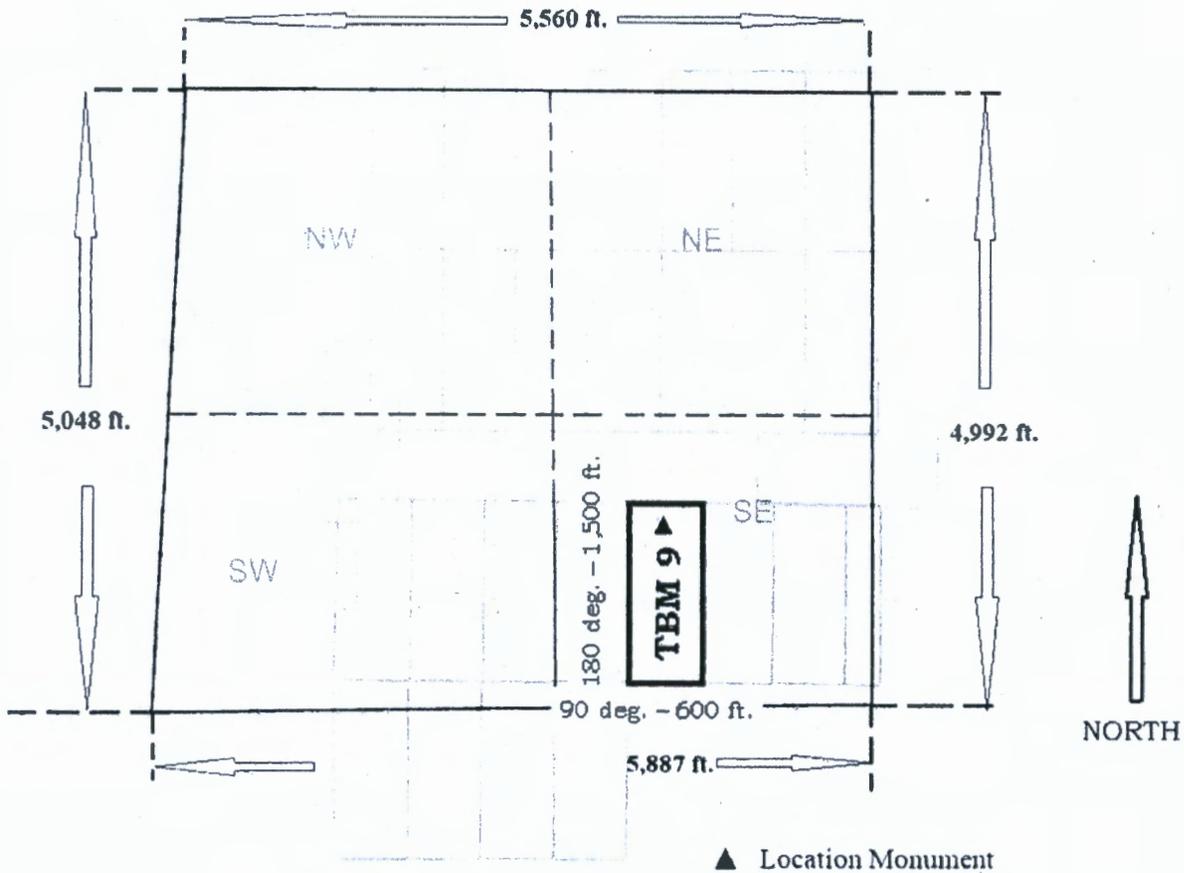
By Danny Sims, Agent for Locator  
3511 Camino del Rio South, Suite 403, San Diego, CA 92108



AMC461123

Mining Claim Map

Lode(x) Placer ( ) Millsite ( )



AHC461123

Scale: 1 inch = 1,500 feet

1. The above map depicts the **TBM 9** mining claim, which is located in Section (s) 31, Township 23N, Range 17W, Gila and Salt River Base and Meridian, Mohave County, Arizona. Total claim acreage 20.66
2. The type of corner and location monuments used are as follows: 2 inch x 2 inch x 5 foot wood posts.
3. The bearings and distances in azimuth degrees and feet between claim corners are depicted on the map.

RECEIVED  
 BLM AZ STATE OFFICE  
 PHOENIX, ARIZONA  
 2020 SEP 17 A 7:59

**FEE# 2020052509**

OFFICIAL RECORDS OF MOHAVE COUNTY  
KRISTI BLAIR, COUNTY RECORDER  
09/15/2020 09:03 AM Fee \$30.00  
PAGE: 1 of 2

**LOCATION NOTICE FOR LODE MINING CLAIM**

NOTICE IS HEREBY GIVEN that the TBM 10 lode mining claim has been located by Oro Golconda LLC, a Nevada limited liability company whose mailing address is 241 Ridge Street, Suite 210, Reno, Nevada 89501.

The general course of this claim is North-South and it is situated in Mohave County, Arizona.

This claim is 1,500 feet in length and 600 feet in width. 20.66 total claim acreage. This claim runs from the location monument on which this location notice is posted on the centerline of the claim approximately 220 feet in a north direction to the north end line and 1,280 feet in a south direction to the south end line.

This claim is marked by six monuments, one at each corner and one at the center of each end line of the claim.

The location monument on which this notice is posted is situated within Section 31, Township 23N, Range 17W, Gila Salt River Base and Meridian, Arizona and this claim encompasses portions of the following quarter section(s), section(s), Township(s) and Range(s) SE ¼ Sec. 31 T23N R17W Gila Salt River Base and Meridian, Arizona.

The locality of this claim with reference to some natural object or permanent monument and additional information (if any) concerning its locality are as follows: Location Monument is located 3,770 feet at a bearing of 198 degrees from the intersection of Sections 29, 30, 31 and 32 T23N R17W Gila Salt River Base and Meridian, Arizona. The above information is shown on the attached map.

The notice of location was posted on the claim and the claim was located on June 21, 2020.

Dated September 14, 2020

Oro Golconda LLC, Locator

  
By Danny Sims, Agent for Locator

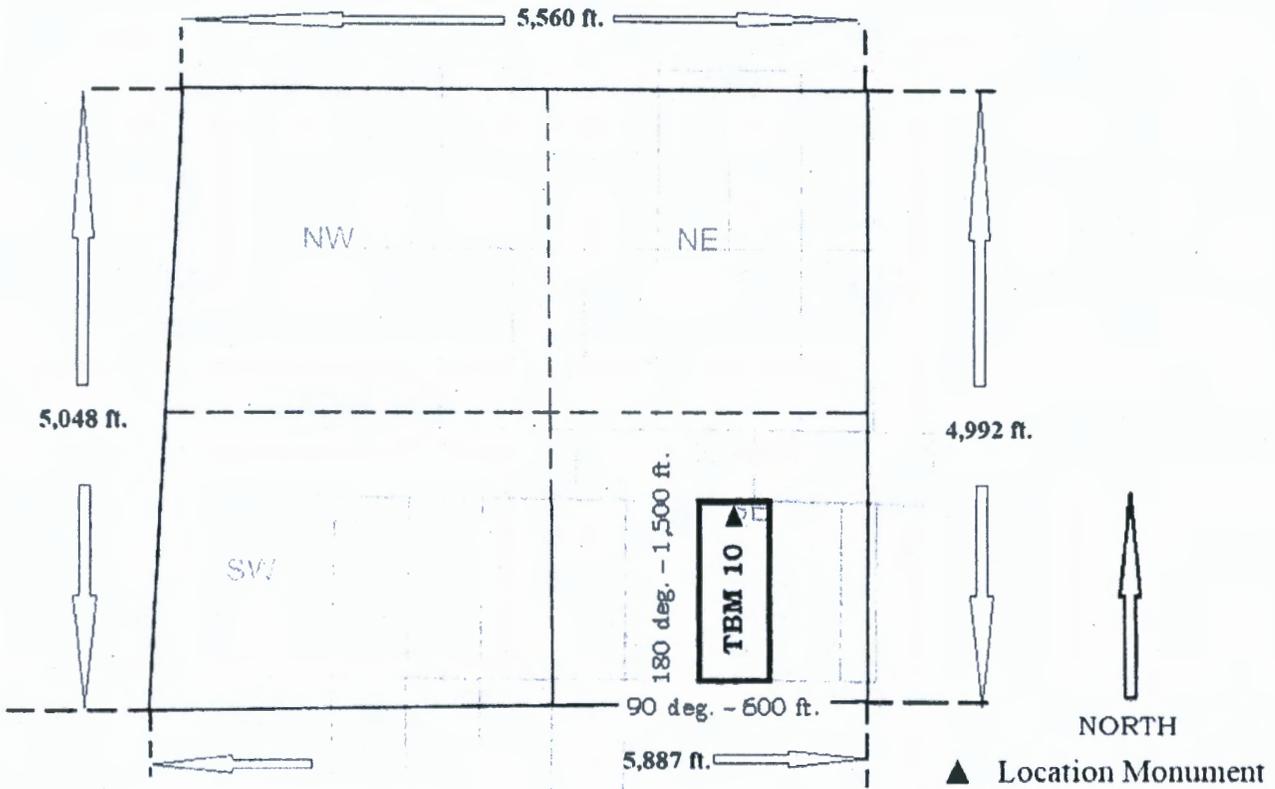
3511 Camino del Rio South, Suite 403, San Diego, CA 92108

RECEIVED  
CLERK OF SUPERIOR COURT  
2020 SEP 17 A 7:59  
PHOENIX, ARIZONA

AMC461124

Mining Claim Map

Lode(x) Placer ( ) Millsite ( )



ANC 461124

Scale: 1 inch = 1,500 feet

1. The above map depicts the TBM 10 mining claim, which is located in Section (s) 31, Township 23N, Range, 17W, Gila and Salt River Base and Meridian, Mohave County, Arizona. Total claim acreage 20.66
2. The type of corner and location monuments used are as follows: 2 inch x 2 inch x 5 foot wood posts.
3. The bearings and distances in azimuth degrees and feet between claim corners are depicted on the map.

RECEIVED  
BLM  
7 STATE OFFICE  
2020 SEP 17 A 7:59  
PHOENIX, ARIZONA

**FEE# 2020052508**

OFFICIAL RECORDS OF MOHAVE COUNTY  
KRISTI BLAIR, COUNTY RECORDER  
09/15/2020 09:03 AM Fee \$30.00  
PAGE: 1 of 2

**LOCATION NOTICE FOR LODE MINING CLAIM**

NOTICE IS HEREBY GIVEN that the TBM 11 lode mining claim has been located by Oro Golconda LLC, a Nevada limited liability company whose mailing address is 241 Ridge Street, Suite 210, Reno, Nevada 89501.

The general course of this claim is North-South and it is situated in

Mohave County, Arizona.

This claim is 1,500 feet in length and 600 feet in width. 20.66 total claim acreage. This claim runs from the location monument on which this location notice is posted on the centerline of the claim approximately 270 feet in a north direction to the north end line and 1,230 feet in a south direction to the south end line.

This claim is marked by six monuments, one at each corner and one at the center of each end line of the claim.

The location monument on which this notice is posted is situated within Section 31, Township 23N, Range 17W, Gila Salt River Base and Meridian, Arizona and this claim encompasses portions of the following quarter section(s), section(s), Township(s) and Range(s) SE ¼ Sec. 31 T23N R17W Gila Salt River Base and Meridian, Arizona.

The locality of this claim with reference to some natural object or permanent monument and additional information (if any) concerning its locality are as follows: Location Monument is located 3,690 feet at a bearing of 189 degrees from the intersection of Sections 29, 30, 31 and 32 T23N R17W Gila Salt River Base and Meridian, Arizona. The above information is shown on the attached map.


The notice of location was posted on the claim and the claim was located on June 21, 2020.

Dated September 14 2020

Oro Golconda LLC, Locator



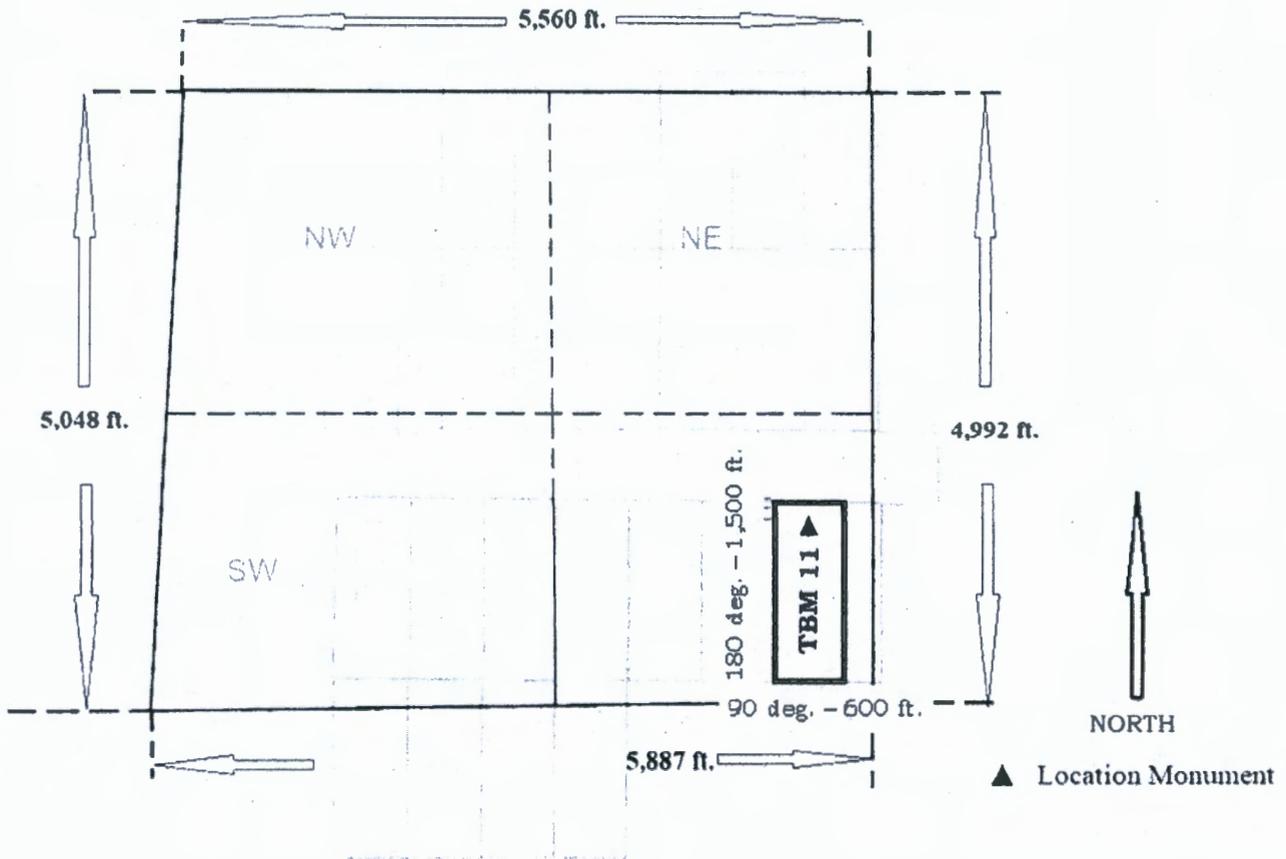
By Danny Sims, Agent for Locator  
3511 Camino del Rio South, Suite 403, San Diego, CA 92108



AMC461125

Mining Claim Map

Lode(x) Placer ( ) Millsite ( )



AMC461125

Scale: 1 inch = 1,500 feet

1. The above map depicts the TBM 11 mining claim, which is located in Section (s) 31, Township 23N, Range 17W, Gila and Salt River Base and Meridian, Mohave County, Arizona. Total claim acreage 20.66
2. The type of corner and location monuments used are as follows: 2 inch x 2 inch x 5 foot wood posts.
3. The bearings and distances in azimuth degrees and feet between claim corners are depicted on the map.

RECEIVED  
 BLM STATE OFFICE  
 PHOENIX, ARIZONA  
 2020 SEP 17 A 1:59

**FEE# 2020052507**

OFFICIAL RECORDS OF MOHAVE COUNTY  
KRISTI BLAIR, COUNTY RECORDER  
09/15/2020 09:02 AM Fee \$30.00  
PAGE: 1 of 2

**LOCATION NOTICE FOR LODE MINING CLAIM**

NOTICE IS HEREBY GIVEN that the TBM 12 lode mining claim has been located by Oro Golconda LLC, a Nevada limited liability company whose mailing address is 241 Ridge Street, Suite 210, Reno, Nevada 89501.

The general course of this claim is North-South and it is situated in

Mohave County, Arizona.

This claim is 1,500 feet in length and 300 feet in width. 10.33 total claim acreage. This claim runs from the location monument on which this location notice is posted on the centerline of the claim approximately 430 feet in a north direction to the north end line and 1,070 feet in a south direction to the south end line.

This claim is marked by six monuments, one at each corner and one at the center of each end line of the claim.

The location monument on which this notice is posted is situated within Section 31, Township 23N, Range 17W, Gila Salt River Base and Meridian, Arizona and this claim encompasses portions of the following quarter section(s), section(s), Township(s) and Range(s) SE ¼ Sec. 31 T23N R17W Gila Salt River Base and Meridian, Arizona.

The locality of this claim with reference to some natural object or permanent monument and additional information (if any) concerning its locality are as follows: Location Monument is located 3,785 feet at a bearing of 182 degrees from the intersection of Sections 29, 30, 31 and 32 T23N R17W Gila Salt River Base and Meridian, Arizona. The above information is shown on the attached map.


The notice of location was posted on the claim and the claim was located on June 21, 2020.

Dated September 19, 2020

Oro Golconda LLC, Locator



By Danny Sims, Agent for Locator  
3511 Camino del Rio South, Suite 403, San Diego, CA 92108

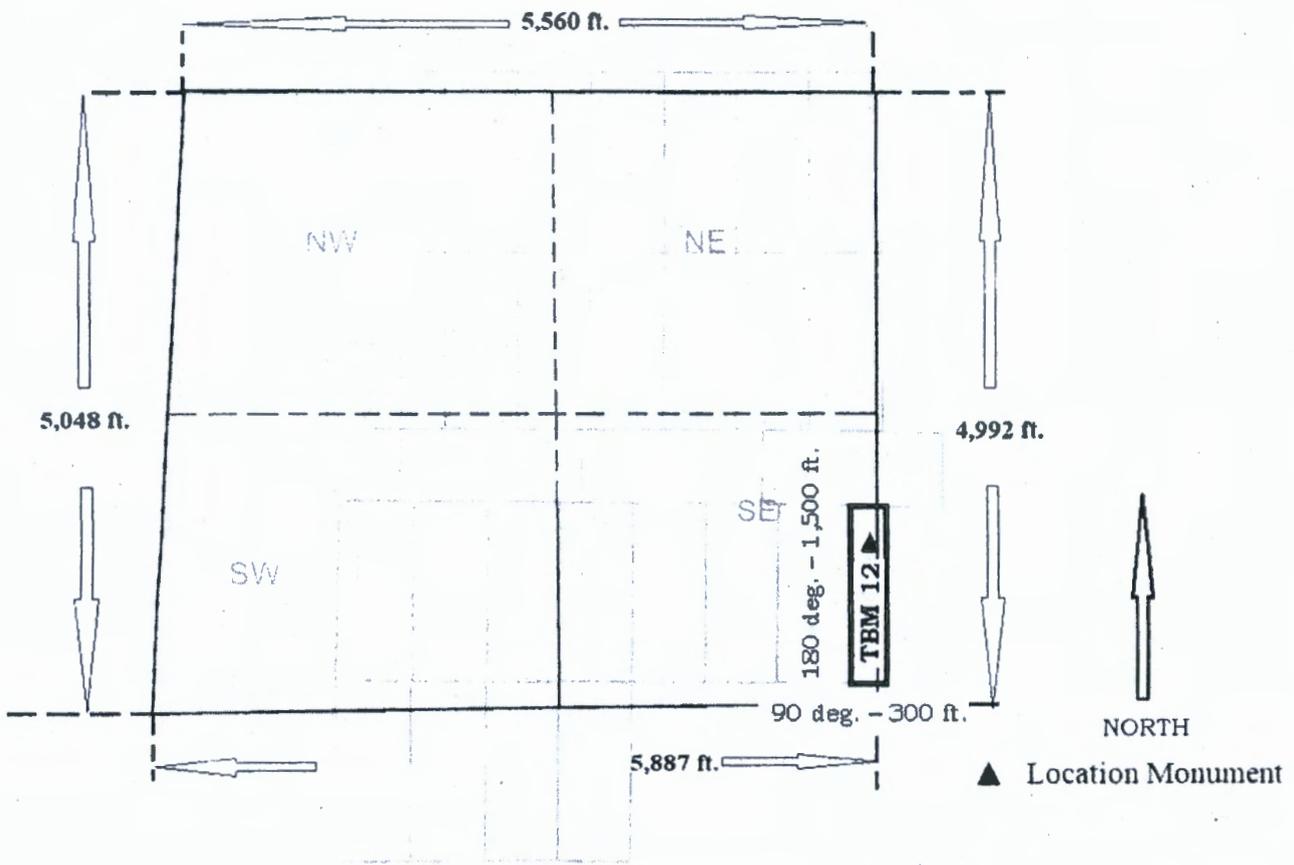


AMC461126

Mining Claim Map

Lode(x) Placer ( ) Millsite ( )

AMC461126



Scale: 1 inch = 1,500 feet

1. The above map depicts the TBM 12 mining claim, which is located in Section (s) 31, Township 23N, Range 17W, Gila and Salt River Base and Meridian, Mohave County, Arizona. Total claim acreage 10.33
2. The type of corner and location monuments used are as follows: 2 inch x 2 inch x 5 foot wood posts.
3. The bearings and distances in azimuth degrees and feet between claim corners are depicted on the map.

RECEIVED  
 BLM STATE OFFICE  
 PHOENIX, ARIZONA  
 2020 SEP 17 A 7:59

**FEE# 2020052503**

OFFICIAL RECORDS OF MOHAVE COUNTY  
KRISTI BLAIR, COUNTY RECORDER  
09/15/2020 09:02 AM Fee \$30.00  
PAGE: 1 of 2

**LOCATION NOTICE FOR LODE MINING CLAIM**

NOTICE IS HEREBY GIVEN that the TBM 13 lode mining claim has been located by Oro Golconda LLC, a Nevada limited liability company whose mailing address is 241 Ridge Street, Suite 210, Reno, Nevada 89501.

The general course of this claim is southeast to northwest at 306 deg.

and it is situated in Mohave County, Arizona.

This claim is 1,500 feet in length and 600 feet in width. 20.66 total claim acreage. This claim runs from the location monument on which this location notice is posted on the centerline of the claim approximately 80 feet in a north 306 deg. direction to the northwest end line and 1,420 feet in a south 126 deg. direction to the southeast end line.

This claim is marked by six monuments, one at each corner and one at the center of each end line of the claim.

The location monument on which this notice is posted is situated within Section 5, Township 22N, Range 17W, Gila Salt River Base and Meridian, Arizona and this claim encompasses portions of the following quarter section(s), section(s), Township(s) and Range(s) SE ¼ Sec. 31 T23N R17W; NE ¼ Sec. 6 T22N R17W; NW ¼ Sec. 5 T22N R17W Gila Salt River Base and Meridian, Arizona.

The locality of this claim with reference to some natural object or permanent monument and additional information (if any) concerning its locality are as follows: Location Monument is located 5,390 feet at a bearing of 358 degrees from the intersection of Sections 5, 6, 7 and 8 T22N R17W Gila Salt River Base and Meridian, Arizona. The above information is shown on the attached map.

The notice of location was posted on the claim and the claim was located on June 25, 2020.

Dated September 14 2020

Oro Golconda LLC, Locator



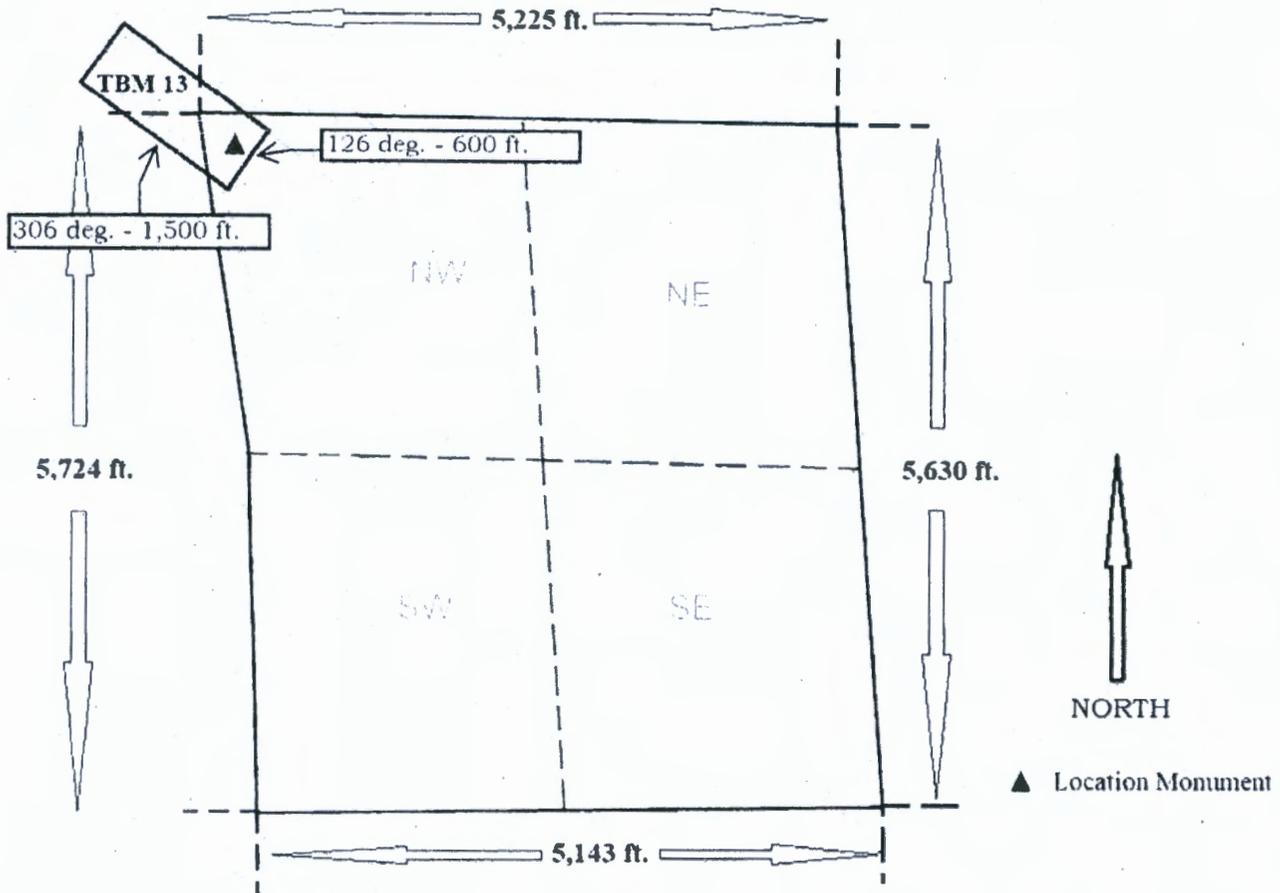
By Danny Sims, Agent for Locator  
3511 Camino del Rio South, Suite 403, San Diego, CA 92108

RECEIVED  
PLMAY STAFF OFFICE  
2020 SEP 17 A 7:59  
PHOENIX, ARIZONA

AMC461127

Mining Claim Map

Lode(x) Placer ( ) Millsite ( )



Scale: 1 inch = 1,500 feet

1. The above map depicts the TBM 13 mining claim, which is located in Section (s) 31, Township 23N, Range 17W; Secs. 5 and 6 T 22N R17W, Gila and Salt River Base and Meridian, Mohave County, Arizona. Total claim acreage 20.66
2. The type of corner and location monuments used are as follows: 2 inch x 2 inch x 5 foot wood posts.
3. The bearings and distances in azimuth degrees and feet between claim corners are depicted on the map.

AMC461127

RECEIVED  
 BUREAU OF STATE OFFICIALS  
 PHOENIX, ARIZONA  
 2020 SEP 17 A 1:59

**FEE# 2020052501**

OFFICIAL RECORDS OF MOHAVE COUNTY  
KRISTI BLAIR, COUNTY RECORDER  
09/15/2020 09:01 AM Fee \$30.00  
PAGE: 1 of 2

**LOCATION NOTICE FOR LODE MINING CLAIM**

NOTICE IS HEREBY GIVEN that the TBM 14 lode mining claim has been located by Oro Golconda LLC, a Nevada limited liability company whose mailing address is 241 Ridge Street, Suite 210, Reno, Nevada 89501.

The general course of this claim is southeast to northwest at 306 deg.

and it is situated in Mohave County, Arizona.

This claim is 1,500 feet in length and 600 feet in width. 20.66 total claim acreage. This claim runs from the location monument on which this location notice is posted on the centerline of the claim approximately 770 feet in a north 306 deg. direction to the northwest end line and 730 feet in a south 126 deg. direction to the southeast end line.

This claim is marked by six monuments, one at each corner and one at the center of each end line of the claim.

The location monument on which this notice is posted is situated within Section 5, Township 22N, Range 17W, Gila Salt River Base and Meridian, Arizona and this claim encompasses portions of the following quarter section(s), section(s), Township(s) and Range(s) SE ¼ Sec. 31 T23N R17W; SW ¼ Sec. 32 T23N R17W; NW ¼ Sec. 5 T22N R17W Gila Salt River Base and Meridian, Arizona.

The locality of this claim with reference to some natural object or permanent monument and additional information (if any) concerning its locality are as follows: Location Monument is located 5,705 feet at a bearing of 4 degrees from the intersection of Sections 5, 6, 7 and 8 T22N R17W Gila Salt River Base and Meridian, Arizona. The above information is shown on the attached map.

The notice of location was posted on the claim and the claim was located on June 25, 2020.

Dated September 14, 2020

Oro Golconda LLC, Locator



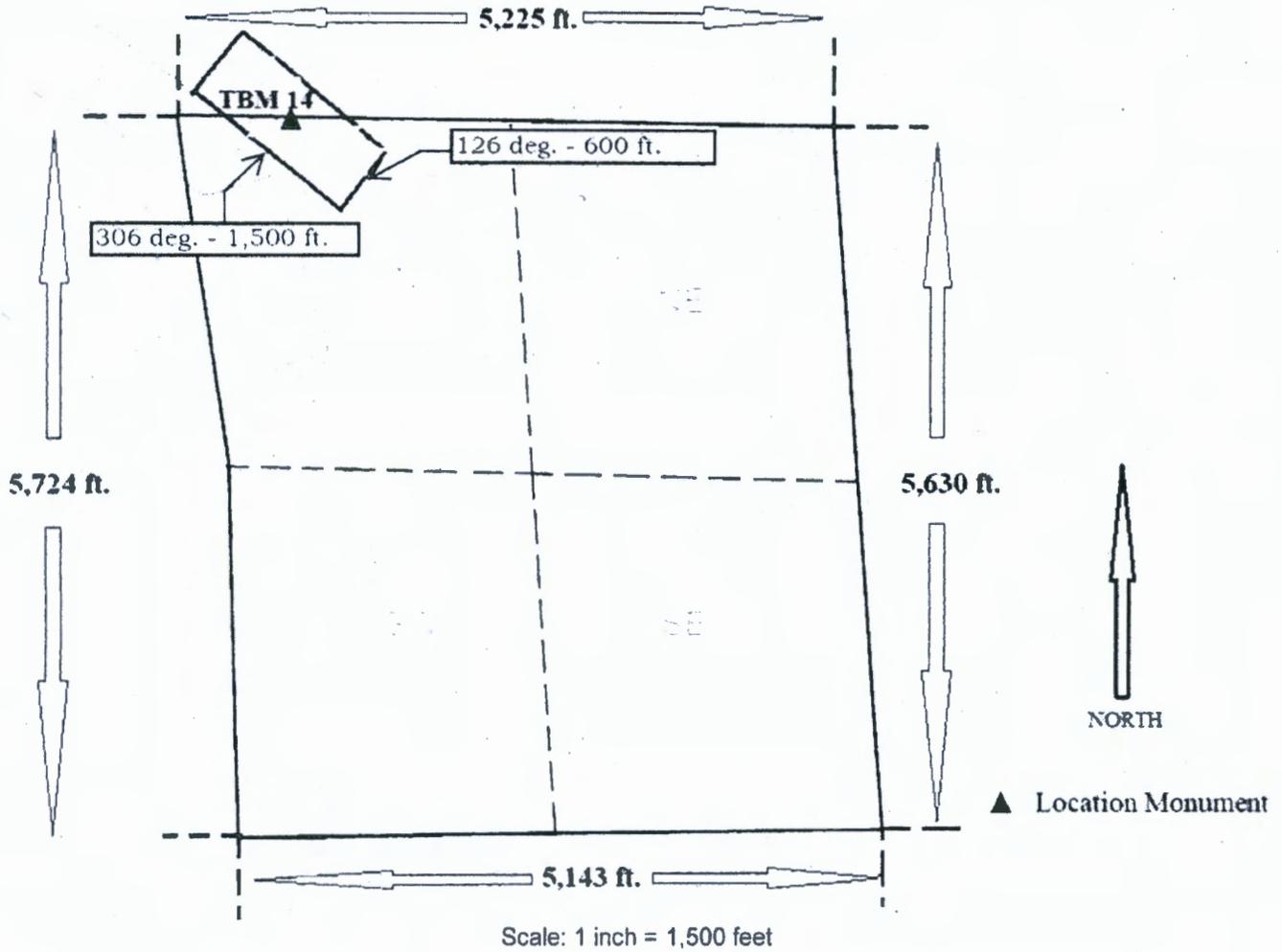
By Danny Sims, Agent for Locator  
3511 Camino del Rio South, Suite 403, San Diego, CA 92108



AMC461128

Mining Claim Map

Lode(x) Placer ( ) Millsite ( )



AH0461128

1. The above map depicts the TBM 14 mining claim, which is located in Section (s) 31 and 32, Township 23N, Range 17W; Sec. 5 T 22N R17W, Gila and Salt River Base and Meridian, Mohave County, Arizona. Total claim acreage 20.66
2. The type of corner and location monuments used are as follows: 2 inch x 2 inch x 5 foot wood posts.
3. The bearings and distances in azimuth degrees and feet between claim corners are depicted on the map.

RECEIVED  
BLM AZ STATE OFFICE  
2020 SEP 17 A 8:00  
PHOENIX, ARIZONA

**FEE# 2020052502**

OFFICIAL RECORDS OF MOHAVE COUNTY  
KRISTI BLAIR, COUNTY RECORDER  
09/15/2020 09:01 AM Fee \$30.00  
PAGE: 1 of 2

**LOCATION NOTICE FOR LODE MINING CLAIM**

NOTICE IS HEREBY GIVEN that the TBM 15 lode mining claim has been located by Oro Golconda LLC, a Nevada limited liability company whose mailing address is 241 Ridge Street, Suite 210, Reno, Nevada 89501.

The general course of this claim is southeast to northwest at 342 deg.

and it is situated in Mohave County, Arizona.

This claim is 1,500 feet in length and 600 feet in width. 20.66 total claim acreage. This claim runs from the location monument on which this location notice is posted on the centerline of the claim approximately 1,185 feet in a north 342 deg. direction to the northwest end line and 315 feet in a south 162 deg. direction to the southeast end line.

This claim is marked by six monuments, one at each corner and one at the center of each end line of the claim.

The location monument on which this notice is posted is situated within Section 5, Township 22N, Range 17W, Gila Salt River Base and Meridian, Arizona and this claim encompasses portions of the following quarter section(s), section(s), Township(s) and Range(s) NW ¼ Sec. 5 T22N R17W Gila Salt River Base and Meridian, Arizona.

The locality of this claim with reference to some natural object or permanent monument and additional information (if any) concerning its locality are as follows: Location Monument is located 4,075 feet at a bearing of 5 degrees from the intersection of Sections 5, 6, 7 and 8 T22N R17W Gila Salt River Base and Meridian, Arizona. The above information is shown on the attached map.

The notice of location was posted on the claim and the claim was located on June 25, 2020.

Dated September 19, 2020

Oro Golconda LLC, Locator



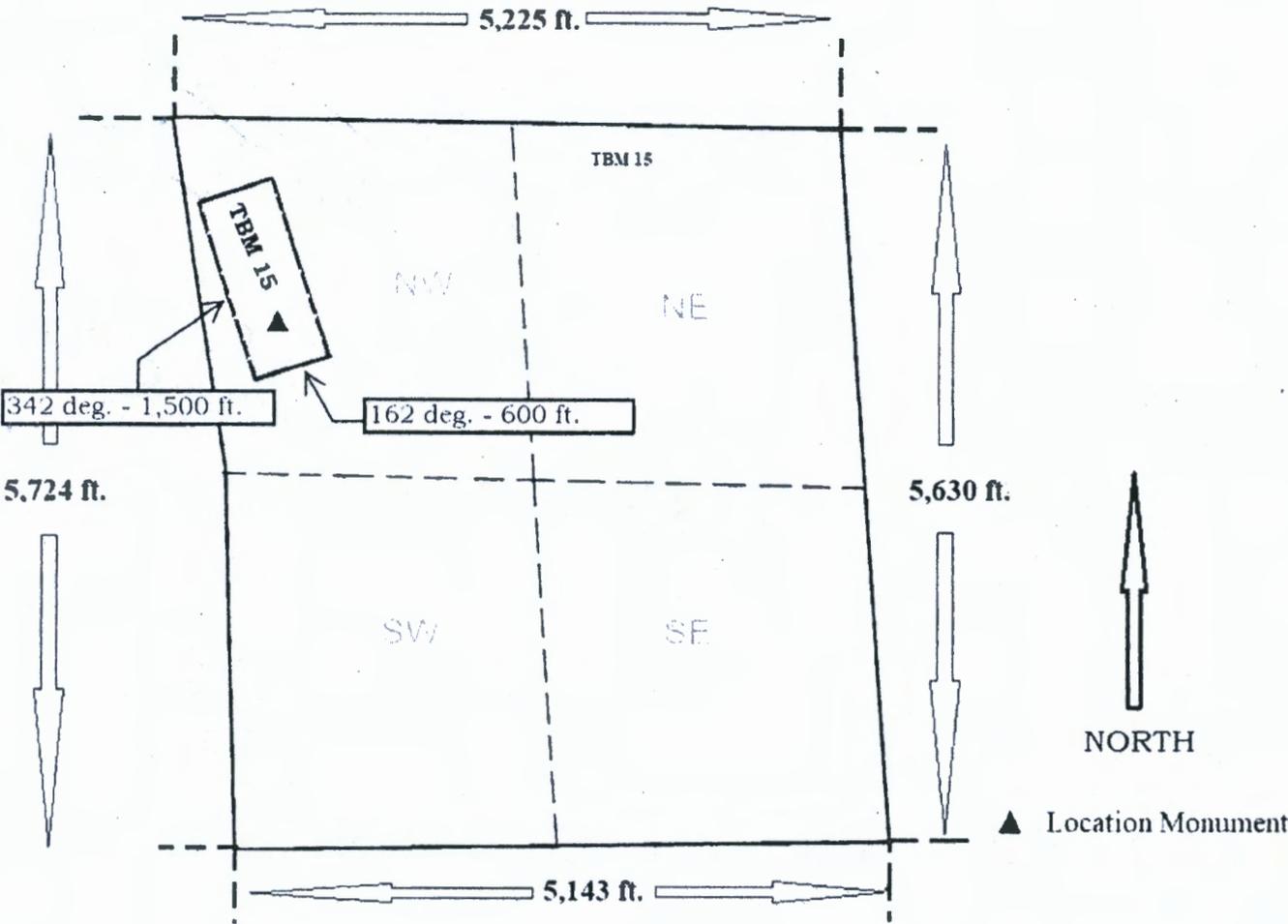
By Danny Sims, Agent for Locator  
3511 Camino del Rio South, Suite 403, San Diego, CA 92108

RECEIVED  
2020 SEP 17 A 8:00  
PHOENIX, ARIZONA

AMC461129

Mining Claim Map

Lode(x) Placer ( ) Millsite ( )



AMC451129

Scale: 1 inch = 1,500 feet

1. The above map depicts the TBM 15 mining claim, which is located in Section, 5 T 22N R17W, Gila and Salt River Base and Meridian, Mohave County, Arizona. Total claim acreage 20.66
2. The type of corner and location monuments used are as follows: 2 inch x 2 inch x 5 foot wood posts.
3. The bearings and distances in azimuth degrees and feet between claim corners are depicted on the map.

RECEIVED  
 BLM AZ STATE OFFICE  
 2020 SEP 17 A 8:00  
 PHOENIX, ARIZONA

**FEE# 2020052500**

OFFICIAL RECORDS OF MOHAVE COUNTY  
KRISTI BLAIR, COUNTY RECORDER  
09/15/2020 09:01 AM Fee \$30.00  
PAGE: 1 of 2

**LOCATION NOTICE FOR LODE MINING CLAIM**

NOTICE IS HEREBY GIVEN that the TBM 16 lode mining claim has been located by Oro Golconda LLC, a Nevada limited liability company whose mailing address is 241 Ridge Street, Suite 210, Reno, Nevada 89501.

The general course of this claim is southeast to northwest at 314 deg.

and it is situated in Mohave County, Arizona.

This claim is 1,500 feet in length and 600 feet in width. 20.66 total claim acreage. This claim runs from the location monument on which this location notice is posted on the centerline of the claim approximately 60 feet in a north 314 deg. direction to the northwest end line and 1,440 feet in a south 134 deg. direction to the southeast end line.

This claim is marked by six monuments, one at each corner and one at the center of each end line of the claim.

The location monument on which this notice is posted is situated within Section 5, Township 22N, Range 17W, Gila Salt River Base and Meridian, Arizona and this claim encompasses portions of the following quarter section(s), section(s), Township(s) and Range(s) NW ¼ Sec. and SW ¼ Sec. 5 T22N R17W Gila Salt River Base and Meridian, Arizona.

The locality of this claim with reference to some natural object or permanent monument and additional information (if any) concerning its locality are as follows: Location Monument is located 3,780 feet at a bearing of 6 degrees from the intersection of Sections 5, 6, 7 and 8 T22N R17W Gila Salt River Base and Meridian, Arizona. The above information is shown on the attached map.


The notice of location was posted on the claim and the claim was located on June 25, 2020.

Dated September 14 2020

Oro Golconda LLC, Locator



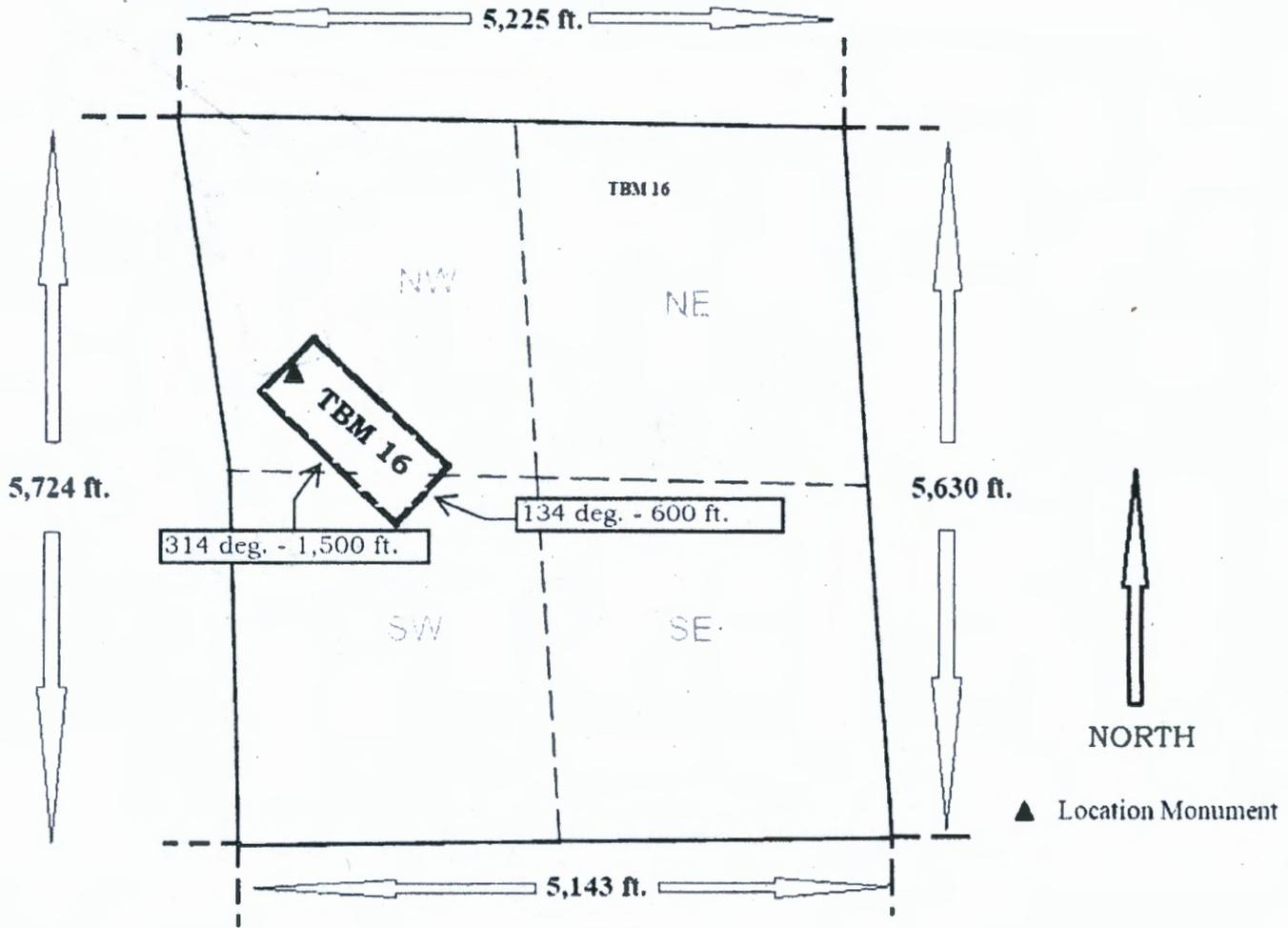
By Danny Sims, Agent for Locator  
3511 Camino del Rio South, Suite 403, San Diego, CA 92108



ANC461130

Mining Claim Map

Lode(x) Placer ( ) Millsite ( )



AMC451130

Scale: 1 inch = 1,500 feet

1. The above map depicts the TBM 16 mining claim, which is located in Section. 5 T 22N R17W, Gila and Salt River Base and Meridian, Mohave County, Arizona. Total claim acreage 20.66
2. The type of corner and location monuments used are as follows: 2 inch x 2 inch x 5 foot wood posts.
3. The bearings and distances in azimuth degrees and feet between claim corners are depicted on the map.

RECEIVED  
 M. A. STATE OFFICE  
 2020 SEP 17 A 8:00  
 PHOENIX, ARIZONA

**FEE# 2020052498**

OFFICIAL RECORDS OF MOHAVE COUNTY  
KRISTI BLAIR, COUNTY RECORDER  
09/15/2020 09:00 AM Fee \$30.00  
PAGE: 1 of 2

**LOCATION NOTICE FOR LODE MINING CLAIM**

NOTICE IS HEREBY GIVEN that the TBM 17 lode mining claim has been located by Oro Golconda LLC, a Nevada limited liability company whose mailing address is 241 Ridge Street, Suite 210, Reno, Nevada 89501.

The general course of this claim is southeast to northwest at 314 deg.

and it is situated in Mohave County, Arizona.

This claim is 1,500 feet in length and 600 feet in width. 20.66 total claim acreage. This claim runs from the location monument on which this location notice is posted on the centerline of the claim approximately 480 feet in a north 314 deg. direction to the northwest end line and 1,020 feet in a south 134 deg. direction to the southeast end line.

This claim is marked by six monuments, one at each corner and one at the center of each end line of the claim.

The location monument on which this notice is posted is situated within Section 5, Township 22N, Range 17W, Gila Salt River Base and Meridian, Arizona and this claim encompasses portions of the following quarter section(s), section(s), Township(s) and Range(s) NW ¼ Sec. 5 T22N R17W Gila Salt River Base and Meridian, Arizona.

The locality of this claim with reference to some natural object or permanent monument and additional information (if any) concerning its locality are as follows: Location Monument is located 4,118 feet at a bearing of 14 degrees from the intersection of Sections 5, 6, 7 and 8 T22N R17W Gila Salt River Base and Meridian, Arizona. The above information is shown on the attached map.


The notice of location was posted on the claim and the claim was located on June 25, 2020.

Dated September 14 2020

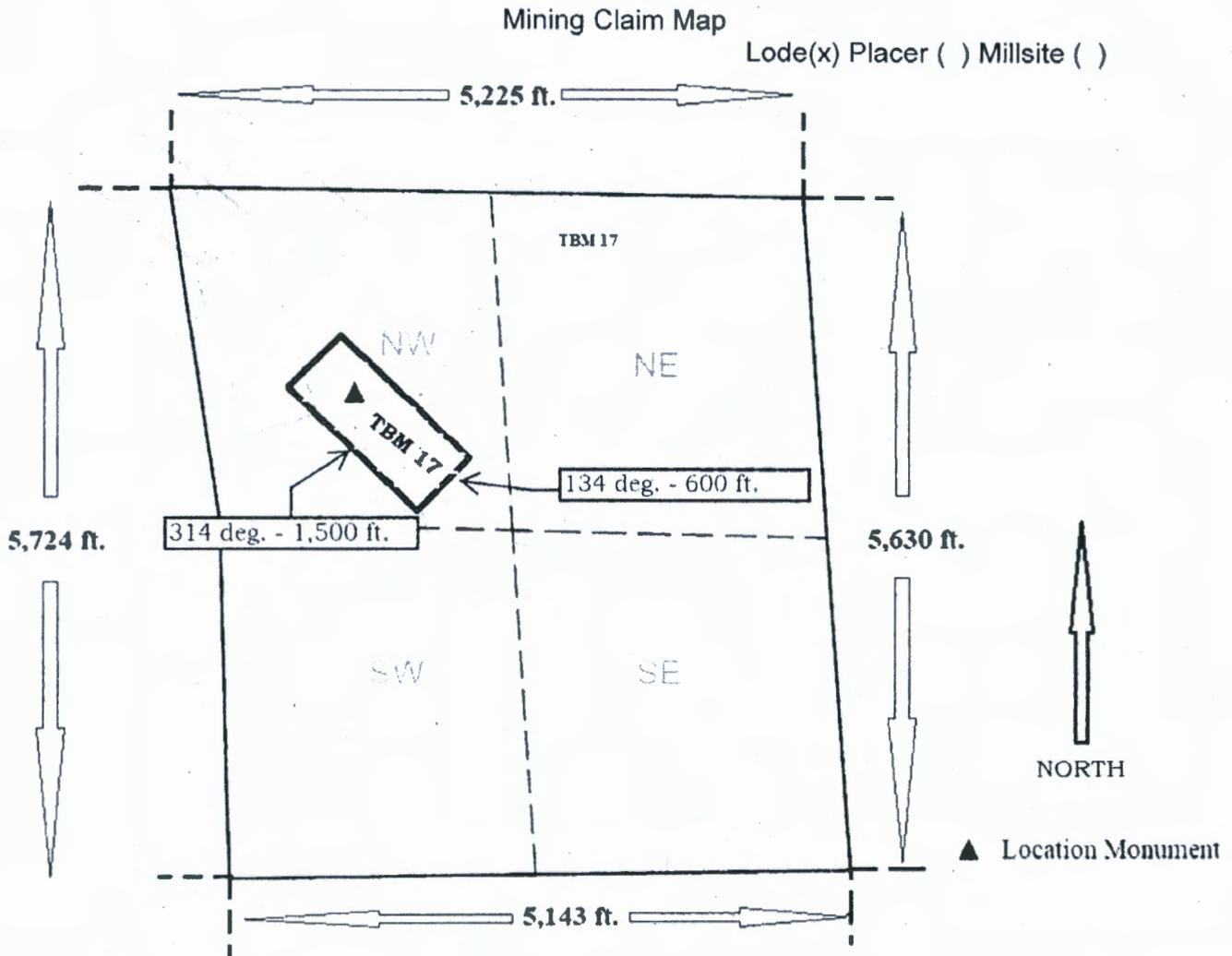
Oro Golconda LLC, Locator



By Danny Sims, Agent for Locator  
3511 Camino del Rio South, Suite 403, San Diego, CA 92108



AMC461131



AN0461131

1. The above map depicts the TBM 17 mining claim, which is located in Section 5 T 22N R17W, Gila and Salt River Base and Meridian, Mohave County, Arizona. Total claim acreage 20.66
2. The type of corner and location monuments used are as follows: 2 inch x 2 inch x 5 foot wood posts.
3. The bearings and distances in azimuth degrees and feet between claim corners are depicted on the map.

RECEIVED  
 DEPT. OF STATE OFFICE  
 2020 SEP 17 A 8:00  
 PHOENIX, ARIZONA

**FEE# 2020052499**

OFFICIAL RECORDS OF MOHAVE COUNTY  
KRISTI BLAIR, COUNTY RECORDER  
09/15/2020 09:00 AM Fee \$30.00  
PAGE: 1 of 2

**LOCATION NOTICE FOR LODE MINING CLAIM**

NOTICE IS HEREBY GIVEN that the TBM 18 lode mining claim has been located by Oro Golconda LLC, a Nevada limited liability company whose mailing address is 241 Ridge Street, Suite 210, Reno, Nevada 89501.

The general course of this claim is southeast to northwest at 348 deg.

and it is situated in Mohave County, Arizona.

This claim is 1,500 feet in length and 600 feet in width. 20.66 total claim acreage. This claim runs from the location monument on which this location notice is posted on the centerline of the claim approximately 150 feet in a north 348 deg. direction to the northwest end line and 1,350 feet in a south 168 deg. direction to the southeast end line.

This claim is marked by six monuments, one at each corner and one at the center of each end line of the claim.

The location monument on which this notice is posted is situated within Section 6, Township 22N, Range 17W, Gila Salt River Base and Meridian, Arizona and this claim encompasses portions of the following quarter section(s), section(s), Township(s) and Range(s) NW ¼ and SW ¼ Sec. 6 T22N R17W Gila Salt River Base and Meridian, Arizona.

The locality of this claim with reference to some natural object or permanent monument and additional information (if any) concerning its locality are as follows: Location Monument is located 5,975 feet at a bearing of 300 degrees from the intersection of Sections 5, 6, 7 and 8 T22N R17W Gila Salt River Base and Meridian, Arizona. The above information is shown on the attached map.

The notice of location was posted on the claim and the claim was located on June 22, 2020.

Dated September 14 2020

Oro Golconda LLC, Locator

  
By Danny Sims, Agent for Locator

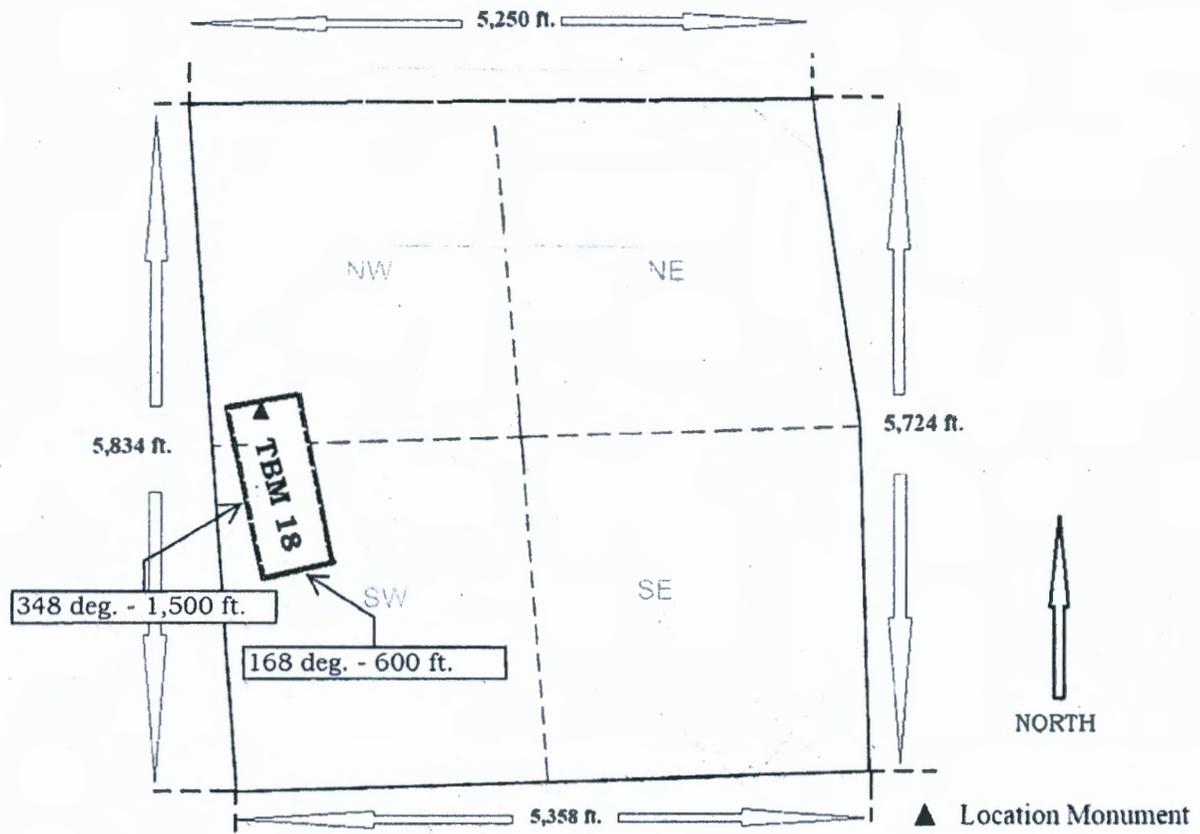
3511 Camino del Rio South, Suite 403, San Diego, CA 92108

RECEIVED  
2020 SEP 17 A 8:00  
PHOENIX, ARIZONA

AMC461132

Mining Claim Map

Lode(x) Placer ( ) Millsite ( )



AMC461132

Scale: 1 inch = 1,500 feet

1. The above map depicts the TBM 18 mining claim, which is located in Section 6 T 22N R17W, Gila and Salt River Base and Meridian, Mohave County, Arizona. Total claim acreage 20.66
2. The type of corner and location monuments used are as follows: 2 inch x 2 inch x 5 foot wood posts.
3. The bearings and distances in azimuth degrees and feet between claim corners are depicted on the map.

RECEIVED  
BLM AZ STATE OFFICE  
2020 SEP 17 A 8:00  
PHOENIX, ARIZONA

**FEE# 2020052495**

OFFICIAL RECORDS OF MOHAVE COUNTY  
KRISTI BLAIR, COUNTY RECORDER  
09/15/2020 08:59 AM Fee \$30.00  
PAGE: 1 of 2

**LOCATION NOTICE FOR LODE MINING CLAIM**

NOTICE IS HEREBY GIVEN that the TBM 19 lode mining claim has been located by Oro Golconda LLC, a Nevada limited liability company whose mailing address is 241 Ridge Street, Suite 210, Reno, Nevada 89501.

The general course of this claim is southeast to northwest at 348 deg.

and it is situated in Mohave County, Arizona.

This claim is 1,500 feet in length and 600 feet in width. 20.66 total claim acreage. This claim runs from the location monument on which this location notice is posted on the centerline of the claim approximately 190 feet in a north 348 deg. direction to the northwest end line and 1,310 feet in a south 168 deg. direction to the southeast end line.

This claim is marked by six monuments, one at each corner and one at the center of each end line of the claim.

The location monument on which this notice is posted is situated within Section 6, Township 22N, Range 17W, Gila Salt River Base and Meridian, Arizona and this claim encompasses portions of the following quarter section(s), section(s), Township(s) and Range(s) NW ¼ and SW ¼ Sec. 6 T22N R17W Gila Salt River Base and Meridian, Arizona.

The locality of this claim with reference to some natural object or permanent monument and additional information (if any) concerning its locality are as follows: Location Monument is located 5,491 feet at a bearing of 304 degrees from the intersection of Sections 5, 6, 7 and 8 T22N R17W Gila Salt River Base and Meridian, Arizona. The above information is shown on the attached map.

The notice of location was posted on the claim and the claim was located on June 22, 2020.

Dated September 14, 2020

Oro Golconda LLC, Locator

  
By Danny Sims, Agent for Locator

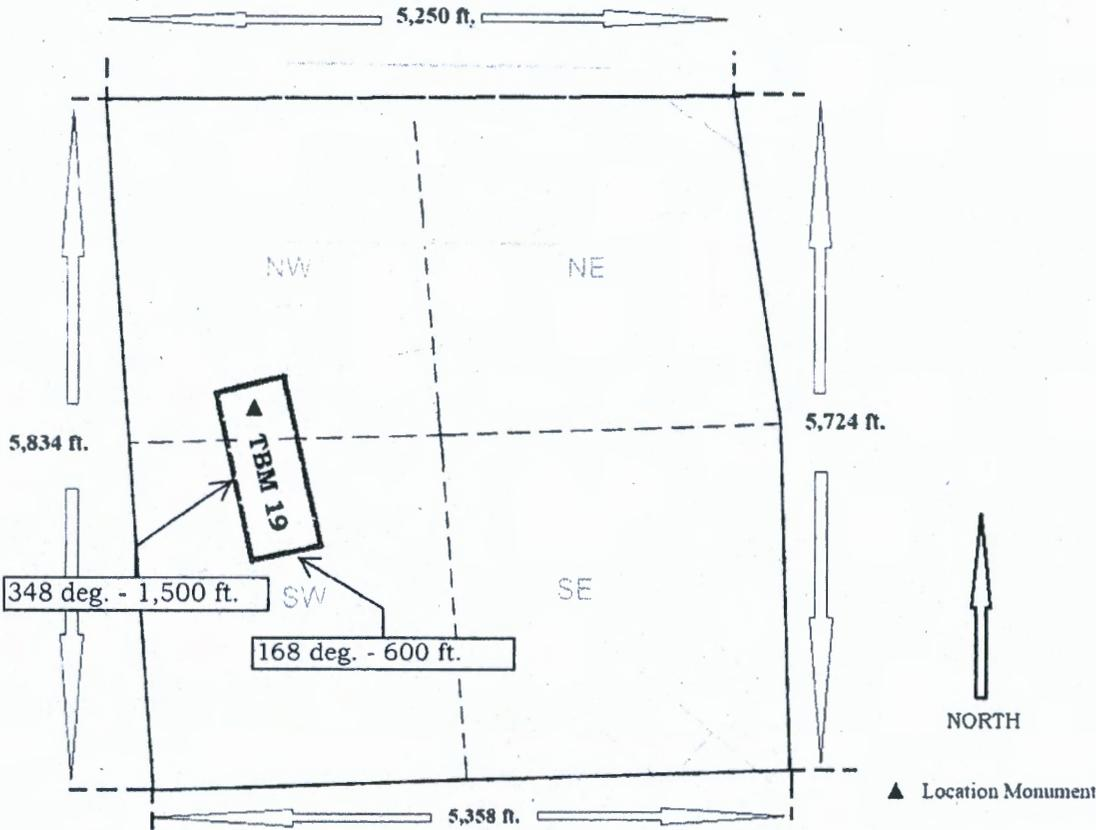
3511 Camino del Rio South, Suite 403, San Diego, CA 92108

RECEIVED  
2020 SEP 17 A 8:00  
PHOENIX, ARIZONA

AMC461133

Mining Claim Map

Lode(x) Placer ( ) Millsite ( )



AMC461133

Scale: 1 inch = 1,500 feet

1. The above map depicts the TBM 19 mining claim, which is located in Section 6 T 22N R17W, Gila and Salt River Base and Meridian, Mohave County, Arizona. Total claim acreage 20.66
2. The type of corner and location monuments used are as follows: 2 inch x 2 inch x 5 foot wood posts.
3. The bearings and distances in azimuth degrees and feet between claim corners are depicted on the map.

RECEIVED  
 BLM AZ STATE OFFICE  
 2020 SEP 17 A 8:01  
 PHOENIX, ARIZONA

**FEE# 2020052494**

OFFICIAL RECORDS OF MOHAVE COUNTY  
KRISTI BLAIR, COUNTY RECORDER  
09/15/2020 08:59 AM Fee \$30.00  
PAGE: 1 of 2

**LOCATION NOTICE FOR LODE MINING CLAIM**

NOTICE IS HEREBY GIVEN that the TBM 20 lode mining claim has been located by Oro Golconda LLC, a Nevada limited liability company whose mailing address is 241 Ridge Street, Suite 210, Reno, Nevada 89501.

The general course of this claim is southeast to northwest at 348 deg.

and it is situated in Mohave County, Arizona.

This claim is 1,500 feet in length and 600 feet in width. 20.66 total claim acreage. This claim runs from the location monument on which this location notice is posted on the centerline of the claim approximately 815 feet in a north 348 deg. direction to the northwest end line and 685 feet in a south 168 deg. direction to the southeast end line.

This claim is marked by six monuments, one at each corner and one at the center of each end line of the claim.

The location monument on which this notice is posted is situated within Section 6, Township 22N, Range 17W, Gila Salt River Base and Meridian, Arizona and this claim encompasses portions of the following quarter section(s), section(s), Township(s) and Range(s) NW ¼ and SW ¼ Sec. 6 T22N R17W Gila Salt River Base and Meridian, Arizona.

The locality of this claim with reference to some natural object or permanent monument and additional information (if any) concerning its locality are as follows: Location Monument is located 4,635 feet at a bearing of 304 degrees from the intersection of Sections 5, 6, 7 and 8 T22N R17W Gila Salt River Base and Meridian, Arizona. The above information is shown on the attached map.


The notice of location was posted on the claim and the claim was located on June 23, 2020.

Dated September 14, 2020

Oro Golconda LLC, Locator



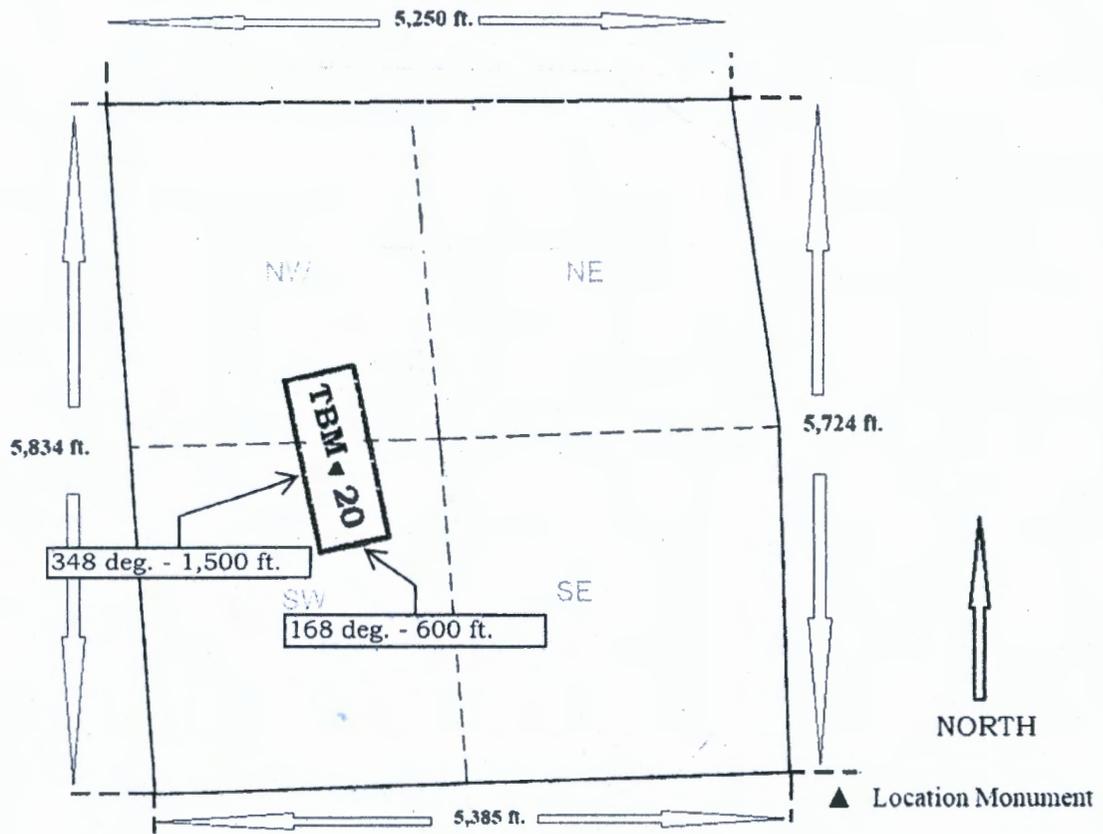
By Danny Sims, Agent for Locator  
3511 Camino del Rio South, Suite 403, San Diego, CA 92108



AMC461134

Mining Claim Map

Lode(x) Placer ( ) Millsite ( )



AMC461134

Scale: 1 inch = 1,500 feet

1. The above map depicts the TBM 20 mining claim, which is located in Section, 6 T 22N R17W, Gila and Salt River Base and Meridian, Mohave County, Arizona. Total claim acreage 20.66
2. The type of corner and location monuments used are as follows: 2 inch x 2 inch x 5 foot wood posts.
3. The bearings and distances in azimuth degrees and feet between claim corners are depicted on the map.

RECEIVED  
BLM A7 STATE OFFICE  
2020 SEP 17 A 8:01  
PHOENIX, ARIZONA

**FEE# 2020052496**

OFFICIAL RECORDS OF MOHAVE COUNTY  
KRISTI BLAIR, COUNTY RECORDER  
09/15/2020 08:59 AM Fee \$30.00  
PAGE: 1 of 2

**LOCATION NOTICE FOR LODE MINING CLAIM**

NOTICE IS HEREBY GIVEN that the TBM 21 lode mining claim has been located by Oro Golconda LLC, a Nevada limited liability company whose mailing address is 241 Ridge Street, Suite 210, Reno, Nevada 89501.

The general course of this claim is southeast to northwest at 348 deg.

and it is situated in Mohave County, Arizona.

This claim is 1,500 feet in length and 600 feet in width. 20.66 total claim acreage. This claim runs from the location monument on which this location notice is posted on the centerline of the claim approximately 930 feet in a north 348 deg. direction to the northwest end line and 570 feet in a south 168 deg. direction to the southeast end line.

This claim is marked by six monuments, one at each corner and one at the center of each end line of the claim.

The location monument on which this notice is posted is situated within Section 6, Township 22N, Range 17W, Gila Salt River Base and Meridian, Arizona and this claim encompasses portions of the following quarter section(s), section(s), Township(s) and Range(s) NW ¼, SE ¼ and SW ¼ Sec. 6 T22N R17W Gila Salt River Base and Meridian, Arizona.

The locality of this claim with reference to some natural object or permanent monument and additional information (if any) concerning its locality are as follows: Location Monument is located 4,635 feet at a bearing of 304 degrees from the intersection of Sections 5, 6, 7 and 8 T22N R17W Gila Salt River Base and Meridian, Arizona. The above information is shown on the attached map.


The notice of location was posted on the claim and the claim was located on June 23, 2020.

Dated September 17, 2020

Oro Golconda LLC, Locator



By Danny Sims, Agent for Locator  
3511 Camino del Rio South, Suite 403, San Diego, CA 92108

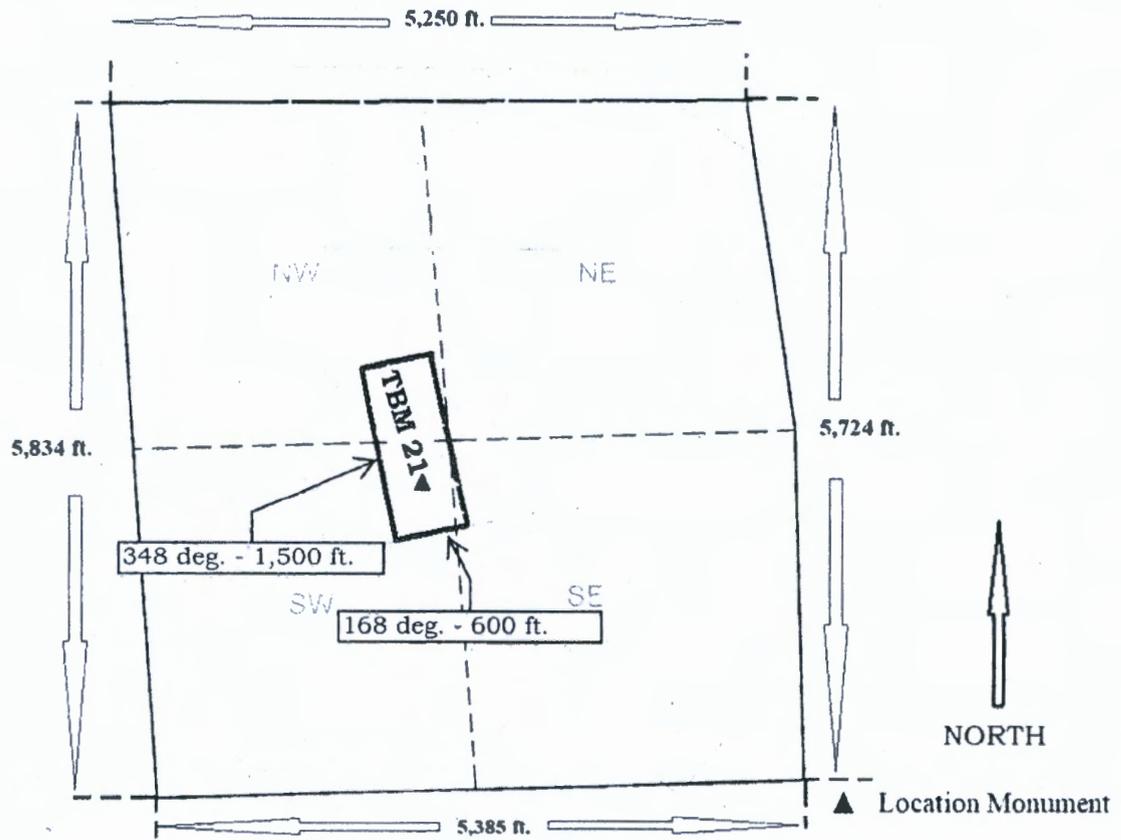


RECEIVED  
R.M.A. STATE OFFICE

AMC461135

Mining Claim Map

Lode(x) Placer ( ) Millsite ( )



AN0461135

Scale: 1 inch = 1,500 feet

1. The above map depicts the TBM 21 mining claim, which is located in Section 6 T 22N R17W, Gila and Salt River Base and Meridian, Mohave County, Arizona. Total claim acreage 20.66
2. The type of corner and location monuments used are as follows: 2 inch x 2 inch x 5 foot wood posts.
3. The bearings and distances in azimuth degrees and feet between claim corners are depicted on the map.

RECEIVED  
 BLM AZ STATE OFFICE  
 2020 SEP 17 A 8:01  
 PHOENIX, ARIZONA

**FEE# 2020052491**

OFFICIAL RECORDS OF MOHAVE COUNTY  
KRISTI BLAIR, COUNTY RECORDER  
09/15/2020 08:58 AM Fee \$30.00  
PAGE: 1 of 2

**LOCATION NOTICE FOR LODE MINING CLAIM**

NOTICE IS HEREBY GIVEN that the TBM 22 lode mining claim has been located by Oro Golconda LLC, a Nevada limited liability company whose mailing address is 241 Ridge Street, Suite 210, Reno, Nevada 89501.

The general course of this claim is southeast to northwest at 348 deg.

and it is situated in Mohave County, Arizona.

This claim is 1,500 feet in length and 600 feet in width. 20.66 total claim acreage. This claim runs from the location monument on which this location notice is posted on the centerline of the claim approximately 850 feet in a north 348 deg. direction to the northwest end line and 750 feet in a south 168 deg. direction to the southeast end line.

This claim is marked by six monuments, one at each corner and one at the center of each end line of the claim.

The location monument on which this notice is posted is situated within Section 6, Township 22N, Range 17W, Gila Salt River Base and Meridian, Arizona and this claim encompasses portions of the following quarter section(s), section(s), Township(s) and Range(s) NW ¼, SE ¼ and NE ¼ Sec. 6 T22N R17W Gila Salt River Base and Meridian, Arizona.


The locality of this claim with reference to some natural object or permanent monument and additional information (if any) concerning its locality are as follows: Location Monument is located 3,885 feet at a bearing of 316 degrees from the intersection of Sections 5, 6, 7 and 8 T22N R17W Gila Salt River Base and Meridian, Arizona. The above information is shown on the attached map.

The notice of location was posted on the claim and the claim was located on June 23, 2020.

Dated September 11, 2020

Oro Golconda LLC, Locator

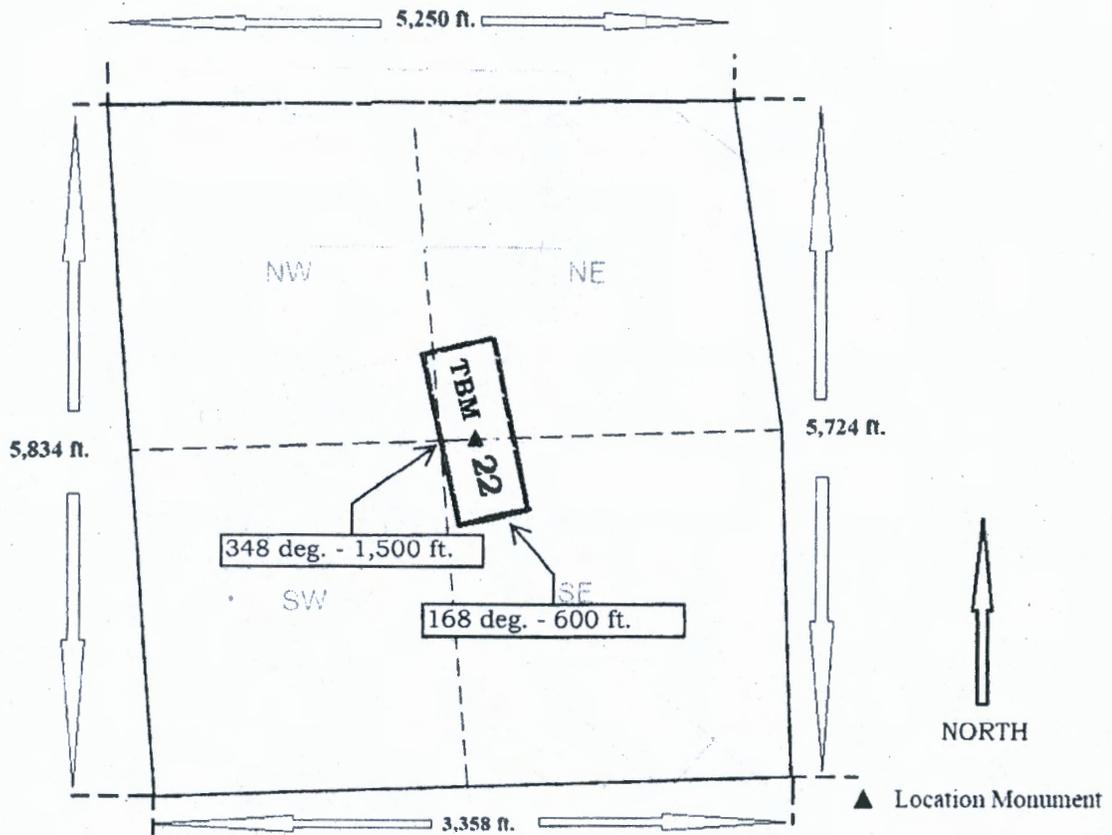
  
By Danny Sims, Agent for Locator  
3511 Camino del Rio South, Suite 403, San Diego, CA 92108



AMC461136

Mining Claim Map

Lode(x) Placer ( ) Millsite ( )



AMC461136

Scale: 1 inch = 1,500 feet

1. The above map depicts the TBM 22 mining claim, which is located in Section, 6 T 22N R17W, Gila and Salt River Base and Meridian, Mohave County, Arizona. Total claim acreage 20.66
2. The type of corner and location monuments used are as follows: 2 inch x 2 inch x 5 foot wood posts.
3. The bearings and distances in azimuth degrees and feet between claim corners are depicted on the map.

RECEIVED  
 DEPARTMENT OF MINES AND METALLURGY  
 PHOENIX, ARIZONA  
 2020 SEP 17 A 8:01

**FEE# 2020052490**

OFFICIAL RECORDS OF MOHAVE COUNTY  
KRISTI BLAIR, COUNTY RECORDER

09/15/2020 08:57 AM Fee \$30.00

PAGE: 1 of 2

**LOCATION NOTICE FOR LODE MINING CLAIM**

NOTICE IS HEREBY GIVEN that the TBM 23 lode mining claim has been located by Oro Golconda LLC, a Nevada limited liability company whose mailing address is 241 Ridge Street, Suite 210, Reno, Nevada 89501.

The general course of this claim is southwest to northeast at 77 deg.

and it is situated in Mohave County, Arizona.

This claim is 1,500 feet in length and 600 feet in width. 20.66 total claim acreage. This claim runs from the location monument on which this location notice is posted on the centerline of the claim approximately 905 feet in a north 77 deg. direction to the northeast end line and 595 feet in a south 257 deg. direction to the southwest end line.

This claim is marked by six monuments, one at each corner and one at the center of each end line of the claim.

The location monument on which this notice is posted is situated within Section 6, Township 22N, Range 17W, Gila Salt River Base and Meridian, Arizona and this claim encompasses portions of the following quarter section(s), section(s), Township(s) and Range(s) NW ¼, Sec. 6 T22N R17W Gila Salt River Base and Meridian, Arizona.

The locality of this claim with reference to some natural object or permanent monument and additional information (if any) concerning its locality are as follows: Location Monument is located 5,570 feet at a bearing of 311 degrees from the intersection of Sections 5, 6, 7 and 8 T22N R17W Gila Salt River Base and Meridian, Arizona. The above information is shown on the attached map.


The notice of location was posted on the claim and the claim was located on June 22, 2020.

Dated September 14, 2020

Oro Golconda LLC, Locator



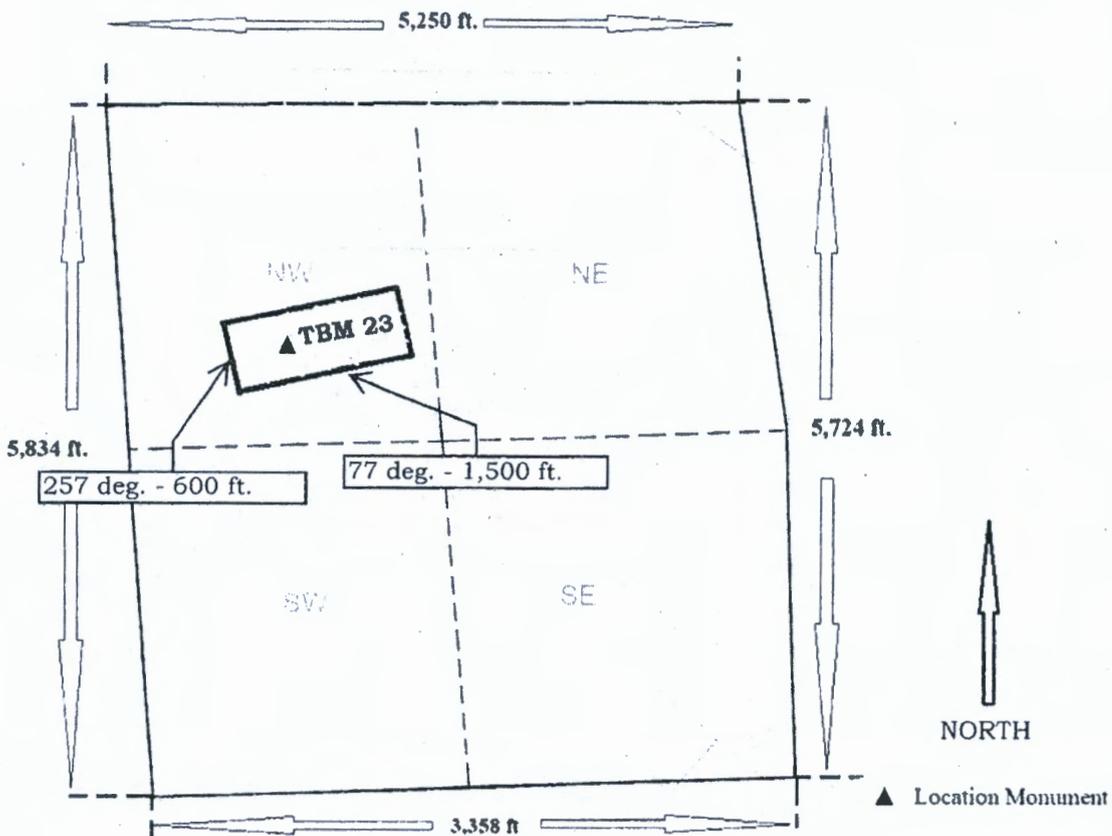
By Danny Sims, Agent for Locator  
3511 Camino del Rio South, Suite 403, San Diego, CA 92108



AMC461137

Mining Claim Map

Lode(x) Placer ( ) Millsite ( )



AMC461137

Scale: 1 inch = 1,500 feet

1. The above map depicts the TBM 23 mining claim, which is located in Section 6 T 22N R17W, Gila and Salt River Base and Meridian, Mohave County, Arizona. Total claim acreage 20.66
2. The type of corner and location monuments used are as follows: 2 inch x 2 inch x 5 foot wood posts.
3. The bearings and distances in azimuth degrees and feet between claim corners are depicted on the map.

RECEIVED  
 STATE OFFICE  
 2020 SEP 17 A 8:01  
 PHOENIX, ARIZONA

**FEE# 2020052492**

OFFICIAL RECORDS OF MOHAVE COUNTY  
KRISTI BLAIR, COUNTY RECORDER  
09/15/2020 08:58 AM Fee \$30.00  
PAGE: 1 of 2

**LOCATION NOTICE FOR LODE MINING CLAIM**

NOTICE IS HEREBY GIVEN that the TBM 24 lode mining claim has been located by Oro Golconda LLC, a Nevada limited liability company whose mailing address is 241 Ridge Street, Suite 210, Reno, Nevada 89501.

The general course of this claim is southeast to northwest at 311 deg.

and it is situated in Mohave County, Arizona.

This claim is 1,500 feet in length and 600 feet in width. 20.66 total claim acreage. This claim runs from the location monument on which this location notice is posted on the centerline of the claim approximately 1,265 feet in a north 311 deg. direction to the northwest end line and 235 feet in a south 131 deg. direction to the southeast end line.

This claim is marked by six monuments, one at each corner and one at the center of each end line of the claim.

The location monument on which this notice is posted is situated within Section 7, Township 22N, Range 17W, Gila Salt River Base and Meridian, Arizona and this claim encompasses portions of the following quarter section(s), section(s), Township(s) and Range(s) NE ¼ Sec. 7 and SE ¼ Sec. 6 T22N R17W Gila Salt River Base and Meridian, Arizona.

The locality of this claim with reference to some natural object or permanent monument and additional information (if any) concerning its locality are as follows: Location Monument is located 1,457 feet at a bearing of 262 degrees from the intersection of Sections 5, 6, 7 and 8 T22N R17W Gila Salt River Base and Meridian, Arizona. The above information is shown on the attached map.

The notice of location was posted on the claim and the claim was located on June 26, 2020.

Dated September 14, 2020

Oro Golconda LLC, Locator



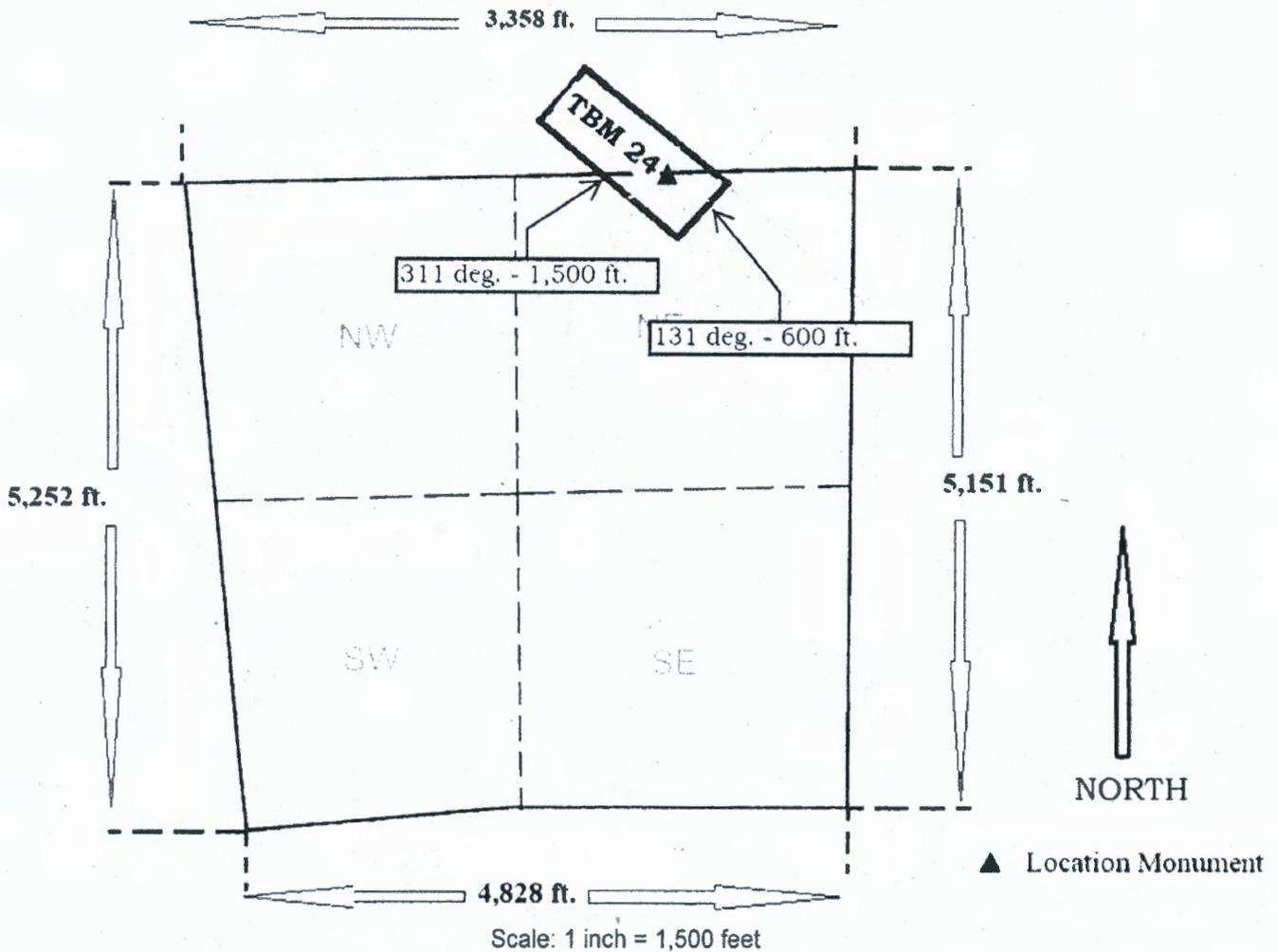
By Danny Sims, Agent for Locator  
3511 Camino del Rio South, Suite 403, San Diego, CA 92108

RECEIVED  
2020 SEP 17 A 8:01  
PHOENIX, ARIZONA

AMC461138

Mining Claim Map

Lode(x) Placer ( ) Millsite ( )



AMC461138

1. The above map depicts the TBM 24 mining claim, which is located in Sections 6 and 7 T 22N R17W, Gila and Salt River Base and Meridian, Mohave County, Arizona. Total claim acreage 20.66
2. The type of corner and location monuments used are as follows: 2 inch x 2 inch x 5 foot wood posts.
3. The bearings and distances in azimuth degrees and feet between claim corners are depicted on the map.

RECEIVED  
 BLM AT STATE OFFICE  
 2020 SEP 17 A 8:01  
 PHOENIX, ARIZONA

**FEE# 2020052489**

OFFICIAL RECORDS OF MOHAVE COUNTY  
KRISTI BLAIR, COUNTY RECORDER  
09/15/2020 08:56 AM Fee \$30.00  
PAGE: 1 of 2

**LOCATION NOTICE FOR LODE MINING CLAIM**

NOTICE IS HEREBY GIVEN that the TBM 25 lode mining claim has been located by Oro Golconda LLC, a Nevada limited liability company whose mailing address is 241 Ridge Street, Suite 210, Reno, Nevada 89501.

The general course of this claim is southeast to northwest at 311 deg.

and it is situated in Mohave County, Arizona.

This claim is 1,500 feet in length and 600 feet in width. 20.66 total claim acreage. This claim runs from the location monument on which this location notice is posted on the centerline of the claim approximately 1,320 feet in a north 311 deg. direction to the northwest end line and 180 feet in a south 131 deg. direction to the southeast end line.

This claim is marked by six monuments, one at each corner and one at the center of each end line of the claim.

The location monument on which this notice is posted is situated within Section 6, Township 22N, Range 17W, Gila Salt River Base and Meridian, Arizona and this claim encompasses portions of the following quarter section(s), section(s), Township(s) and Range(s) NE ¼ Sec. 7 and SE ¼ Sec. 6 T22N R17W Gila Salt River Base and Meridian, Arizona.


The locality of this claim with reference to some natural object or permanent monument and additional information (if any) concerning its locality are as follows: Location Monument is located 1,030 feet at a bearing of 282 degrees from the intersection of Sections 5, 6, 7 and 8 T22N R17W Gila Salt River Base and Meridian, Arizona. The above information is shown on the attached map.

The notice of location was posted on the claim and the claim was located on June 26, 2020.

Dated September 19, 2020

Oro Golconda LLC, Locator

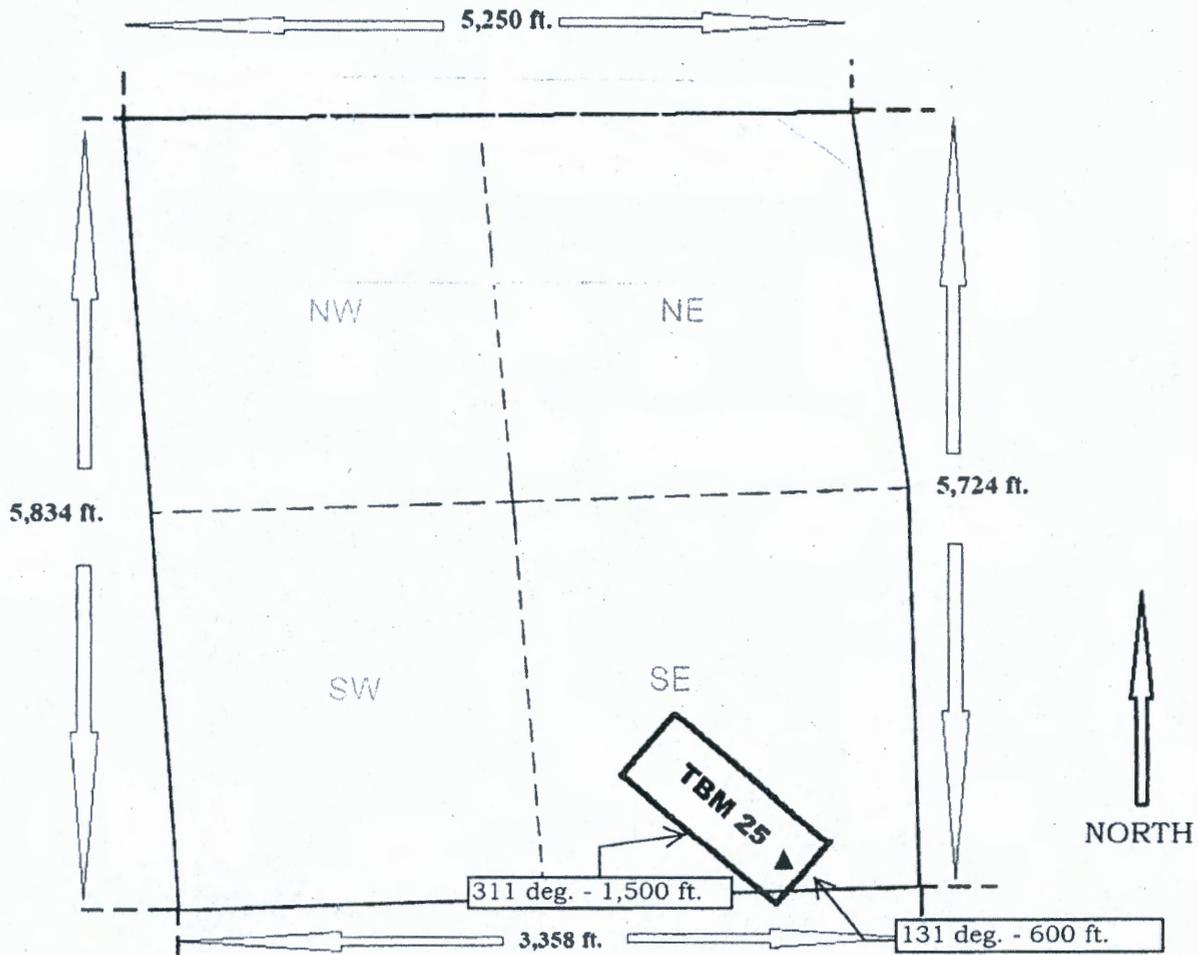
  
By Danny Sims, Agent for Locator  
3511 Camino del Rio South, Suite 403, San Diego, CA 92108



AMC461139

Mining Claim Map

Lode(x) Placer ( ) Millsite ( )



AMC461139

▲ Location Monument

Scale: 1 inch = 1,500 feet

1. The above map depicts the TBM 25 mining claim, which is located in Sections 6 and 7 T 22N R17W, Gila and Salt River Base and Meridian, Mohave County, Arizona. Total claim acreage 20.66.
2. The type of corner and location monuments used are as follows: 2 inch x 2 inch x 5 foot wood posts.
3. The bearings and distances in azimuth degrees and feet between claim corners are depicted on the map.

RECEIVED  
 GILM AZ STATE OFFICE  
 2020 SEP 17 A 8:02  
 PHOENIX, ARIZONA

**FEE# 2020052488**

OFFICIAL RECORDS OF MOHAVE COUNTY  
KRISTI BLAIR, COUNTY RECORDER  
09/15/2020 08:56 AM Fee \$30.00  
PAGE: 1 of 2

**LOCATION NOTICE FOR LODE MINING CLAIM**

NOTICE IS HEREBY GIVEN that the TBM 26 lode mining claim has been located by Oro Golconda LLC, a Nevada limited liability company whose mailing address is 241 Ridge Street, Suite 210, Reno, Nevada 89501.

The general course of this claim is southeast to northwest at 311 deg.

and it is situated in Mohave County, Arizona.

This claim is 1,500 feet in length and 600 feet in width. 20.66 total claim acreage. This claim runs from the location monument on which this location notice is posted on the centerline of the claim approximately 280 feet in a north 311 deg. direction to the northwest end line and 1,220 feet in a south 131 deg. direction to the southeast end line.

This claim is marked by six monuments, one at each corner and one at the center of each end line of the claim.

The location monument on which this notice is posted is situated within Section 6, Township 22N, Range 17W, Gila Salt River Base and Meridian, Arizona and this claim encompasses portions of the following quarter section(s), section(s), Township(s) and Range(s) SE ¼ Sec. 6 T22N R17W Gila Salt River Base and Meridian, Arizona.

The locality of this claim with reference to some natural object or permanent monument and additional information (if any) concerning its locality are as follows: Location Monument is located 1,935 feet at a bearing of 314 degrees from the intersection of Sections 5, 6, 7 and 8 T22N R17W Gila Salt River Base and Meridian, Arizona. The above information is shown on the attached map.

The notice of location was posted on the claim and the claim was located on June 26, 2020.

Dated September 14, 2020

Oro Golconda LLC, Locator

  
By Danny Sims, Agent for Locator

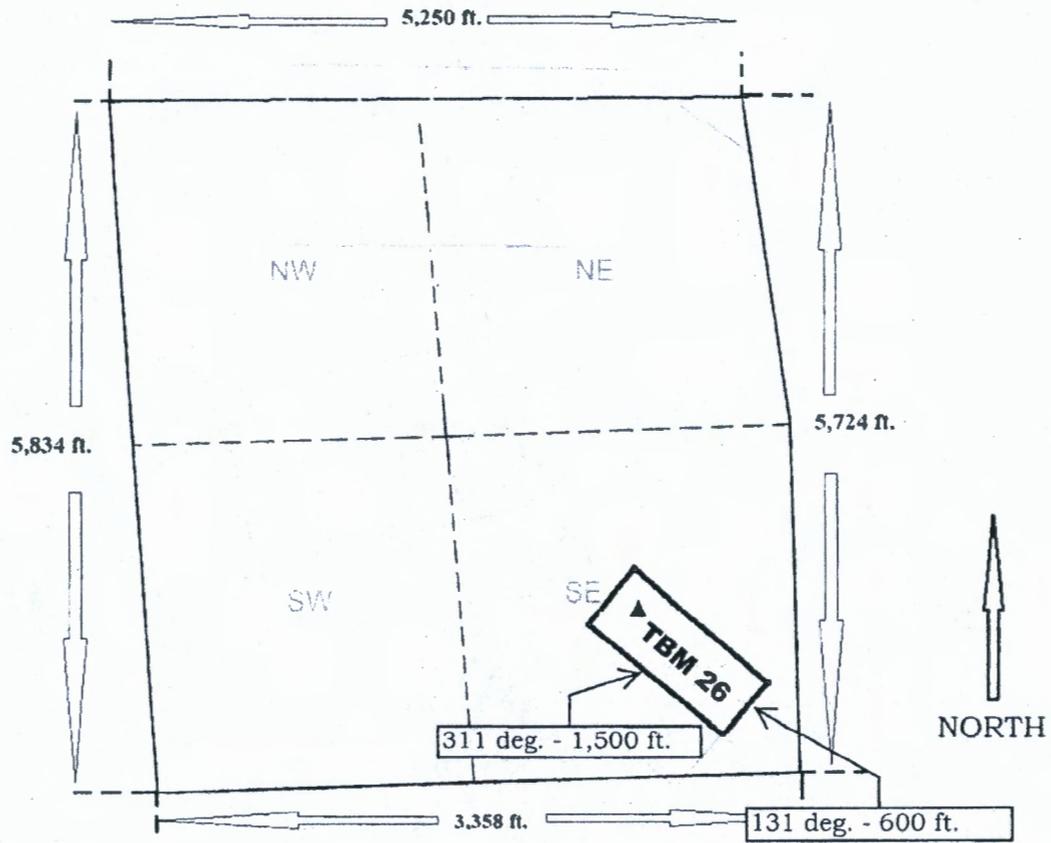
3511 Camino del Rio South, Suite 403, San Diego, CA 92108

RECEIVED  
2020 SEP 17 A 8:02  
PHOENIX, ARIZONA

AMC461140

Mining Claim Map

Lode(x) Placer ( ) Millsite ( )



ANCI61140

Scale: 1 inch = 1,500 feet

▲ Location Monument

1. The above map depicts the TBM 26 mining claim, which is located in Sections 6 T 22N R17W, Gila and Salt River Base and Meridian, Mohave County, Arizona. Total claim acreage 20.66
2. The type of corner and location monuments used are as follows: 2 inch x 2 inch x 5 foot wood posts.
3. The bearings and distances in azimuth degrees and feet between claim corners are depicted on the map.

RECEIVED  
 D.L.M. STATE OFFICE  
 2020 SEP 17 A 8:02  
 PHOENIX, ARIZONA

**FEE# 2020052486**

OFFICIAL RECORDS OF MOHAVE COUNTY  
KRISTI BLAIR, COUNTY RECORDER  
09/15/2020 08:56 AM Fee \$30.00  
PAGE: 1 of 2

**LOCATION NOTICE FOR LODE MINING CLAIM**

NOTICE IS HEREBY GIVEN that the TBM 27 lode mining claim has been located by Oro Golconda LLC, a Nevada limited liability company whose mailing address is 241 Ridge Street, Suite 210, Reno, Nevada 89501.

The general course of this claim is southeast to northwest at 311 deg.

and it is situated in Mohave County, Arizona.

This claim is 1,500 feet in length and 600 feet in width. 20.66 total claim acreage. This claim runs from the location monument on which this location notice is posted on the centerline of the claim approximately 1,260 feet in a north 311 deg. direction to the northwest end line and 240 feet in a south 131 deg. direction to the southeast end line.

This claim is marked by six monuments, one at each corner and one at the center of each end line of the claim.


The location monument on which this notice is posted is situated within Section 7, Township 22N, Range 17W, Gila Salt River Base and Meridian, Arizona and this claim encompasses portions of the following quarter section(s), section(s), Township(s) and Range(s) NE ¼ Sec. 7 and NW ¼ Sec. 8 T22N R17W Gila Salt River Base and Meridian, Arizona.

The locality of this claim with reference to some natural object or permanent monument and additional information (if any) concerning its locality are as follows: Location Monument is located 1,218 feet at a bearing of 196 degrees from the intersection of Sections 5, 6, 7 and 8 T22N R17W Gila Salt River Base and Meridian, Arizona. The above information is shown on the attached map.


The notice of location was posted on the claim and the claim was located on June 26, 2020.

Dated September 14, 2020

Oro Golconda LLC, Locator



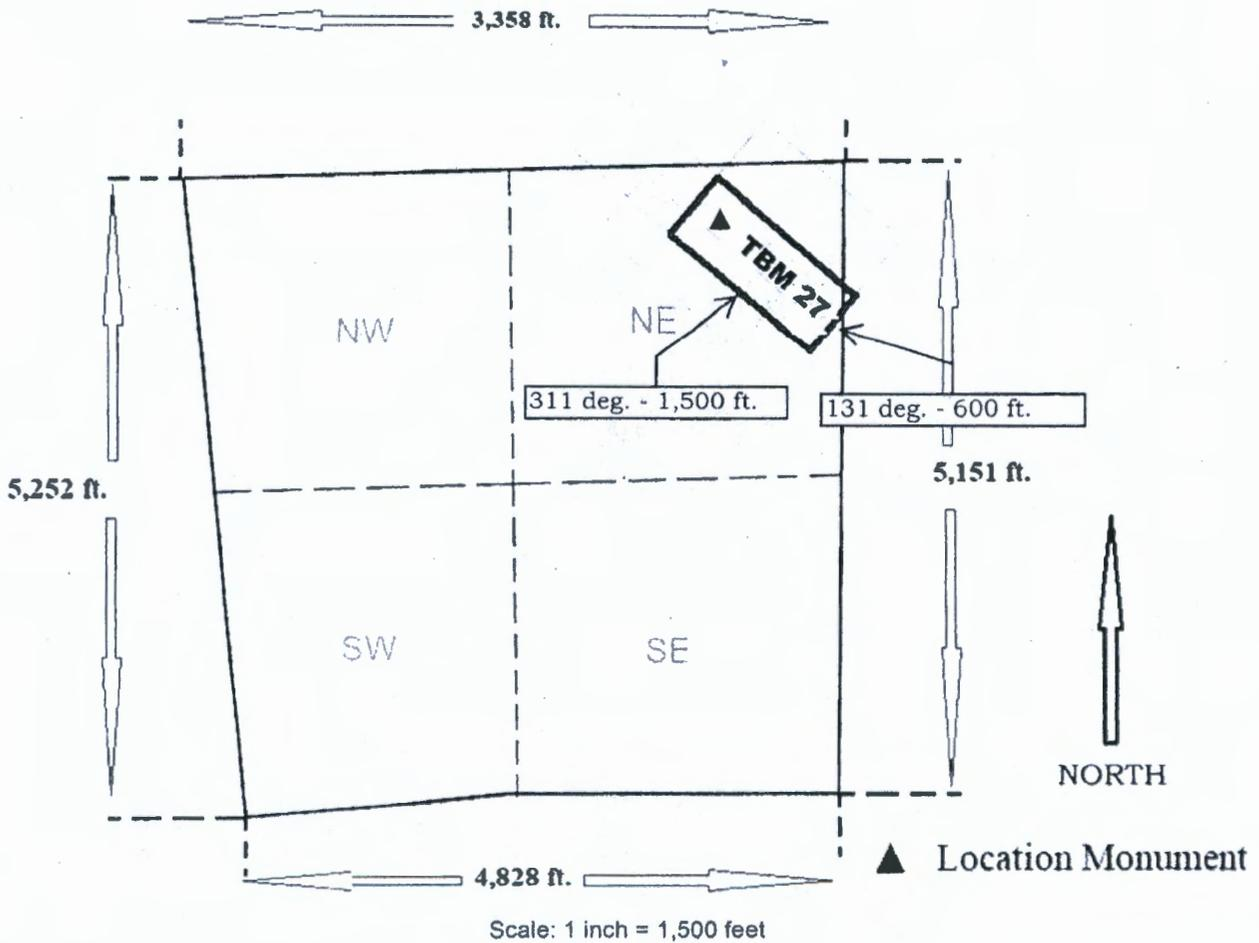
By Danny Sims, Agent for Locator  
3511 Camino del Rio South, Suite 403, San Diego, CA 92108



AMC461141

Mining Claim Map

Lode(x) Placer ( ) Millsite ( )



AMC 461141

1. The above map depicts the TBM 27 mining claim, which is located in Sections 7 and 8 T 22N R 17W, Gila and Salt River Base and Meridian, Mohave County, Arizona. Total claim acreage 20.66
2. The type of corner and location monuments used are as follows: 2 inch x 2 inch x 5 foot wood posts
3. The bearings and distances in azimuth degrees and feet between claim corners are depicted on the map

RECEIVED  
BLM STATE OFFICE  
2020 SEP 17 A 8:02  
PIEDMONT, ARIZONA

**FEE# 2020052483**

OFFICIAL RECORDS OF MOHAVE COUNTY  
KRISTI BLAIR, COUNTY RECORDER  
09/15/2020 08:54 AM Fee \$30.00  
PAGE: 1 of 2

**LOCATION NOTICE FOR LODE MINING CLAIM**

NOTICE IS HEREBY GIVEN that the TBM 28 lode mining claim has been located by Oro Golconda LLC, a Nevada limited liability company whose mailing address is 241 Ridge Street, Suite 210, Reno, Nevada 89501.

The general course of this claim is southeast to northwest at 311 deg.

and it is situated in Mohave County, Arizona.

This claim is 1,500 feet in length and 600 feet in width. 20.66 total claim acreage. This claim runs from the location monument on which this location notice is posted on the centerline of the claim approximately 1,120 feet in a north 311 deg. direction to the northwest end line and 380 feet in a south 131 deg. direction to the southeast end line.

This claim is marked by six monuments, one at each corner and one at the center of each end line of the claim.

The location monument on which this notice is posted is situated within Section 7, Township 22N, Range 17W, Gila Salt River Base and Meridian, Arizona and this claim encompasses portions of the following quarter section(s), section(s), Township(s) and Range(s) SE ¼ Sec. 6, NE ¼ Sec. 7 and NW ¼ Sec. 8 T22N R17W Gila Salt River Base and Meridian, Arizona.

The locality of this claim with reference to some natural object or permanent monument and additional information (if any) concerning its locality are as follows: Location Monument is located 630 feet at a bearing of 184 degrees from the intersection of Sections 5, 6, 7 and 8 T22N R17W Gila Salt River Base and Meridian, Arizona. The above information is shown on the attached map.


The notice of location was posted on the claim and the claim was located on June 26, 2020.

Dated September 14, 2020

Oro Golconda LLC, Locator



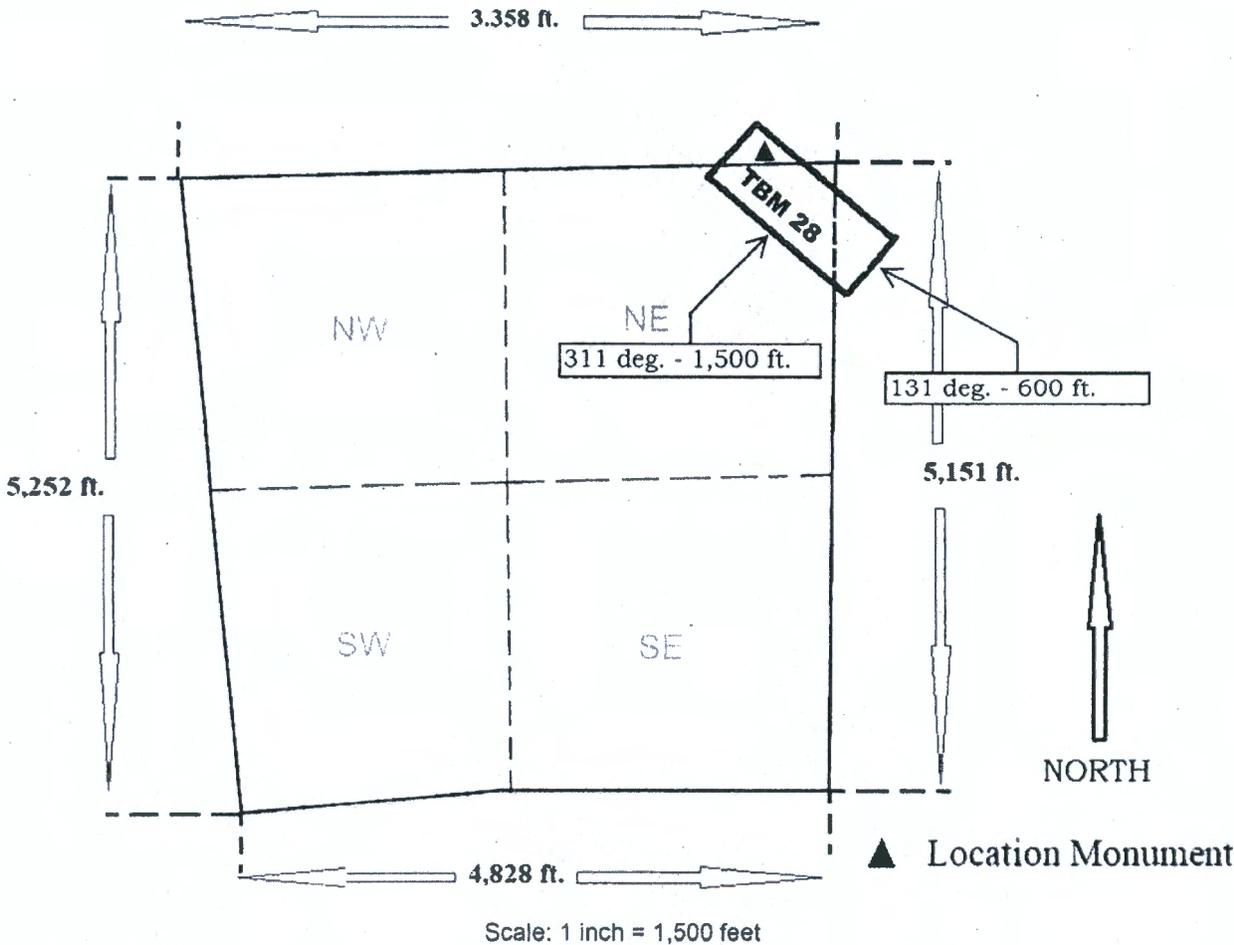
By Danny Sims, Agent for Locator  
3511 Camino del Rio South, Suite 403, San Diego, CA 92108



AMC461142

Mining Claim Map

Lode(x) Placer ( ) Millsite ( )



ANC461142

1. The above map depicts the TBM 28 mining claim, which is located in Sections 6, 7 and 8 T 22N R17W, Gila and Salt River Base and Meridian, Mohave County, Arizona. Total claim acreage 20.66
2. The type of corner and location monuments used are as follows: 2 inch x 2 inch x 5 foot wood posts.
3. The bearings and distances in azimuth degrees and feet between claim corners are depicted on the map.

RECEIVED  
 BLM ASSOCIATE OFFICE  
 2020 SEP 17 A 8:02  
 PHOENIX, ARIZONA

**FEE# 2020052485**

OFFICIAL RECORDS OF MOHAVE COUNTY  
KRISTI BLAIR, COUNTY RECORDER  
09/15/2020 08:54 AM Fee \$30.00  
PAGE: 1 of 2

**LOCATION NOTICE FOR LODE MINING CLAIM**

NOTICE IS HEREBY GIVEN that the TBM 29 lode mining claim has been located by Oro Golconda LLC, a Nevada limited liability company whose mailing address is 241 Ridge Street, Suite 210, Reno, Nevada 89501.

The general course of this claim is southeast to northwest at 311 deg.

and it is situated in Mohave County, Arizona.

This claim is 1,500 feet in length and 600 feet in width. 20.66 total claim acreage. This claim runs from the location monument on which this location notice is posted on the centerline of the claim approximately 545 feet in a north 311 deg. direction to the northwest end line and 955 feet in a south 131 deg. direction to the southeast end line.

This claim is marked by six monuments, one at each corner and one at the center of each end line of the claim.

The location monument on which this notice is posted is situated within Section 7, Township 22N, Range 17W, Gila Salt River Base and Meridian, Arizona and this claim encompasses portions of the following quarter section(s), section(s), Township(s) and Range(s) NE ¼ Sec. 7 T22N R17W Gila Salt River Base and Meridian, Arizona.

The locality of this claim with reference to some natural object or permanent monument and additional information (if any) concerning its locality are as follows: Location Monument is located 1,106 feet at a bearing of 244 degrees from the intersection of Sections 5, 6, 7 and 8 T22N R17W Gila Salt River Base and Meridian, Arizona. The above information is shown on the attached map.


The notice of location was posted on the claim and the claim was located on June 26, 2020.

Dated September 14, 2020

Oro Golconda LLC, Locator



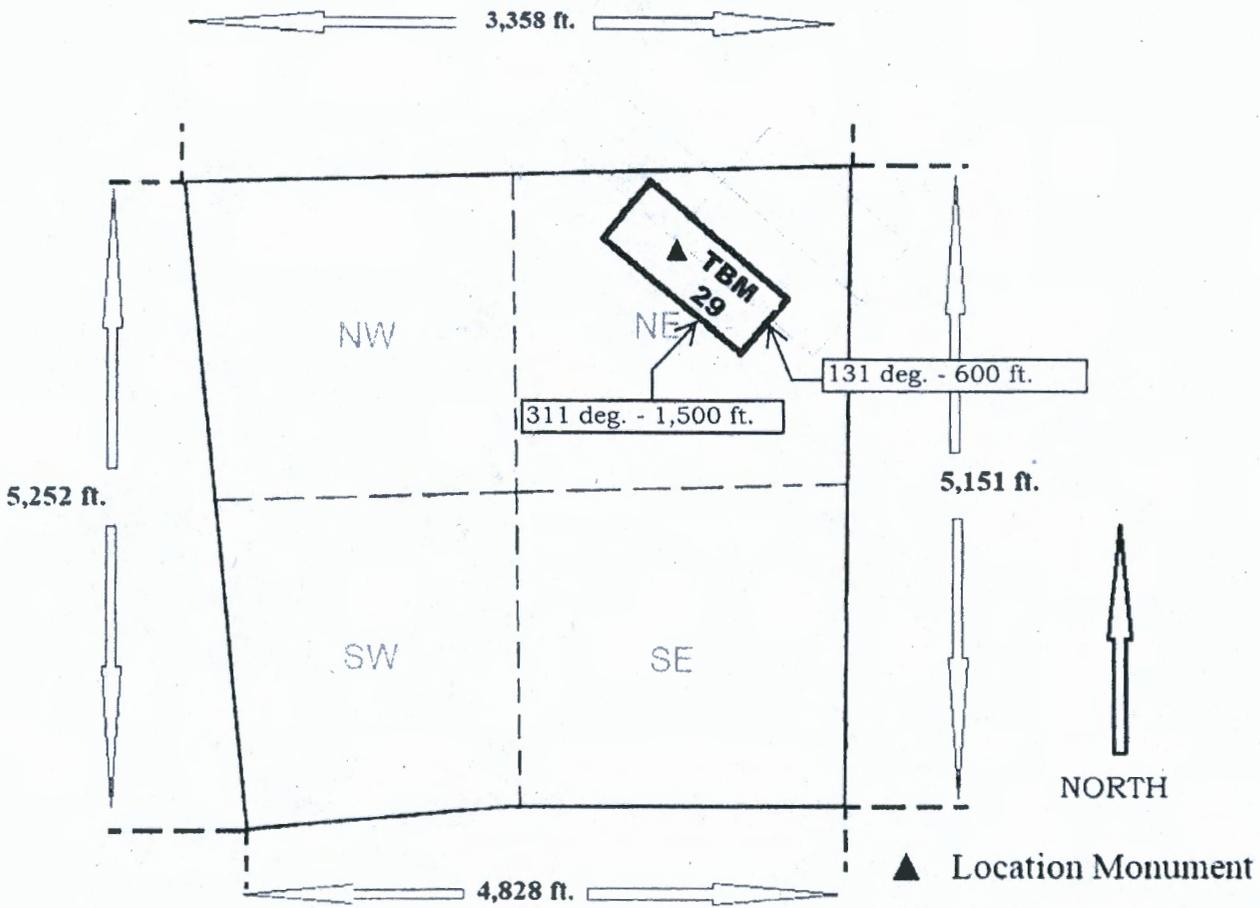
By Danny Sims, Agent for Locator  
3511 Camino del Rio South, Suite 403, San Diego, CA 92108



AMC461143

Mining Claim Map

Lode(x) Placer ( ) Millsite ( )



AN0461143

Scale: 1 inch = 1,500 feet

1. The above map depicts the TBM 29 mining claim, which is located in Section 7 T 22N R17W, Gila and Salt River Base and Meridian, Mohave County, Arizona. Total claim acreage 20.66
2. The type of corner and location monuments used are as follows: 2 inch x 2 inch x 5 foot wood posts.
3. The bearings and distances in azimuth degrees and feet between claim corners are depicted on the map.

RECEIVED  
BLM AZ STATE OFFICE  
2020 SEP 17 A 8:02  
PHOENIX, ARIZONA

**FEE# 2020052484**

OFFICIAL RECORDS OF MOHAVE COUNTY  
KRISTI BLAIR, COUNTY RECORDER  
09/15/2020 08:54 AM Fee \$30.00  
PAGE: 1 of 2

**LOCATION NOTICE FOR LODE MINING CLAIM**

NOTICE IS HEREBY GIVEN that the TBM 30 lode mining claim has been located by Oro Golconda LLC, a Nevada limited liability company whose mailing address is 241 Ridge Street, Suite 210, Reno, Nevada 89501.

The general course of this claim is North-South and it is situated in

Mohave County, Arizona.

This claim is 1,500 feet in length and 600 feet in width. 20.66 total claim acreage. This claim runs from the location monument on which this location notice is posted on the centerline of the claim approximately 1,355 feet in a north direction to the north end line and 145 feet in a south direction to the south end line.

This claim is marked by six monuments, one at each corner and one at the center of each end line of the claim.

The location monument on which this notice is posted is situated within Section 31, Township 23N, Range 17W, Gila Salt River Base and Meridian, Arizona and this claim encompasses portions of the following quarter section(s), section(s), Township(s) and Range(s) NW ¼ Sec. 31 T23N R17W; SW ¼ Sec. 30 T23N R17W Gila Salt River Base and Meridian, Arizona.

The locality of this claim with reference to some natural object or permanent monument and additional information (if any) concerning its locality are as follows: Location Monument is located 3,963 feet at a bearing of 253 degrees from the intersection of Sections 29, 30, 31 and 32 T23N R17W Gila Salt River Base and Meridian, Arizona. The above information is shown on the attached map.


The notice of location was posted on the claim and the claim was located on June 23, 2020.

Dated September 14, 2020

Oro Golconda LLC, Locator



By Danny Sims, Agent for Locator  
3511 Camino del Rio South, Suite 403, San Diego, CA 92108

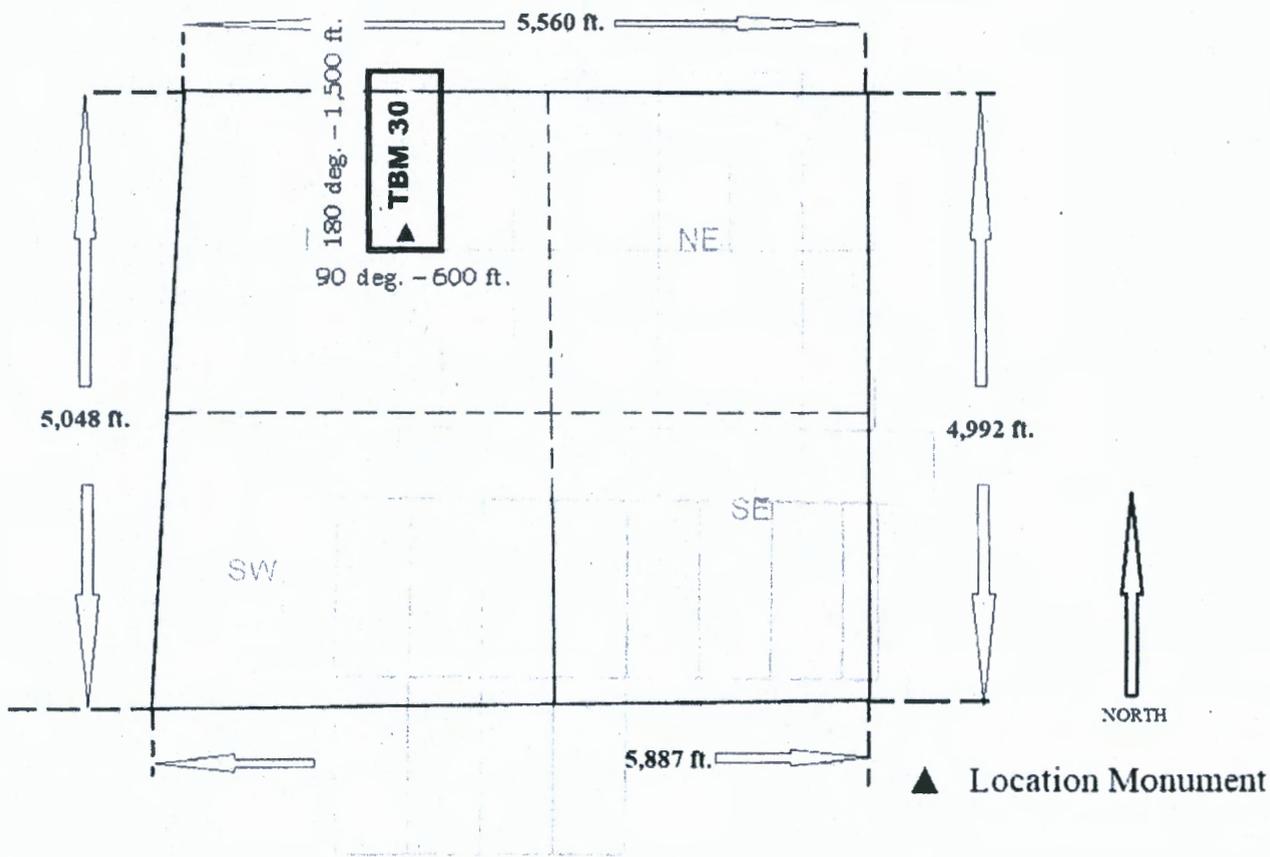


RECEIVED  
B...  
...  
...

ANCL461144

Mining Claim Map

Lode(x) Placer ( ) Millsite ( )



Scale: 1 inch = 1,500 feet

1. The above map depicts the TBM 30 mining claim, which is located in Section (s) 30 and 31, Township 23N, Range 17W, Gila and Salt River Base and Meridian, Mohave County, Arizona. Total claim acreage 20.66
2. The type of corner and location monuments used are as follows: 2 inch x 2 inch x 5 foot wood posts
3. The bearings and distances in azimuth degrees and feet between claim corners are depicted on the map.

ANC 61144

RECEIVED  
 AZ STATE OFFICE  
 20 SEP 17 A 8:02  
 PHOENIX, ARIZONA

**FEE# 2020052481**

OFFICIAL RECORDS OF MOHAVE COUNTY  
KRISTI BLAIR, COUNTY RECORDER  
09/15/2020 08:53 AM Fee \$30.00  
PAGE: 1 of 2

**LOCATION NOTICE FOR LODE MINING CLAIM**

NOTICE IS HEREBY GIVEN that the TBM 31 lode mining claim has been located by Oro Golconda LLC, a Nevada limited liability company whose mailing address is 241 Ridge Street, Suite 210, Reno, Nevada 89501.

The general course of this claim is North-South and it is situated in

Mohave County, Arizona.

This claim is 1,500 feet in length and 600 feet in width. 20.66 total claim acreage. This claim runs from the location monument on which this location notice is posted on the centerline of the claim approximately 1,150 feet in a north direction to the north end line and 350 feet in a south direction to the south end line.

This claim is marked by six monuments, one at each corner and one at the center of each end line of the claim.


The location monument on which this notice is posted is situated within Section 31, Township 23N, Range 17W, Gila Salt River Base and Meridian, Arizona and this claim encompasses portions of the following quarter section(s), section(s), Township(s) and Range(s) NW ¼ Sec. 31 T23N R17W; SW ¼ Sec. 30 T23N R17W Gila Salt River Base and Meridian, Arizona.


The locality of this claim with reference to some natural object or permanent monument and additional information (if any) concerning its locality are as follows: Location Monument is located 3,420 feet at a bearing of 254 degrees from the intersection of Sections 29, 30, 31 and 32 T23N R17W Gila Salt River Base and Meridian, Arizona. The above information is shown on the attached map.

The notice of location was posted on the claim and the claim was located on June 23, 2020.

Dated September 17, 2020

Oro Golconda LLC, Locator

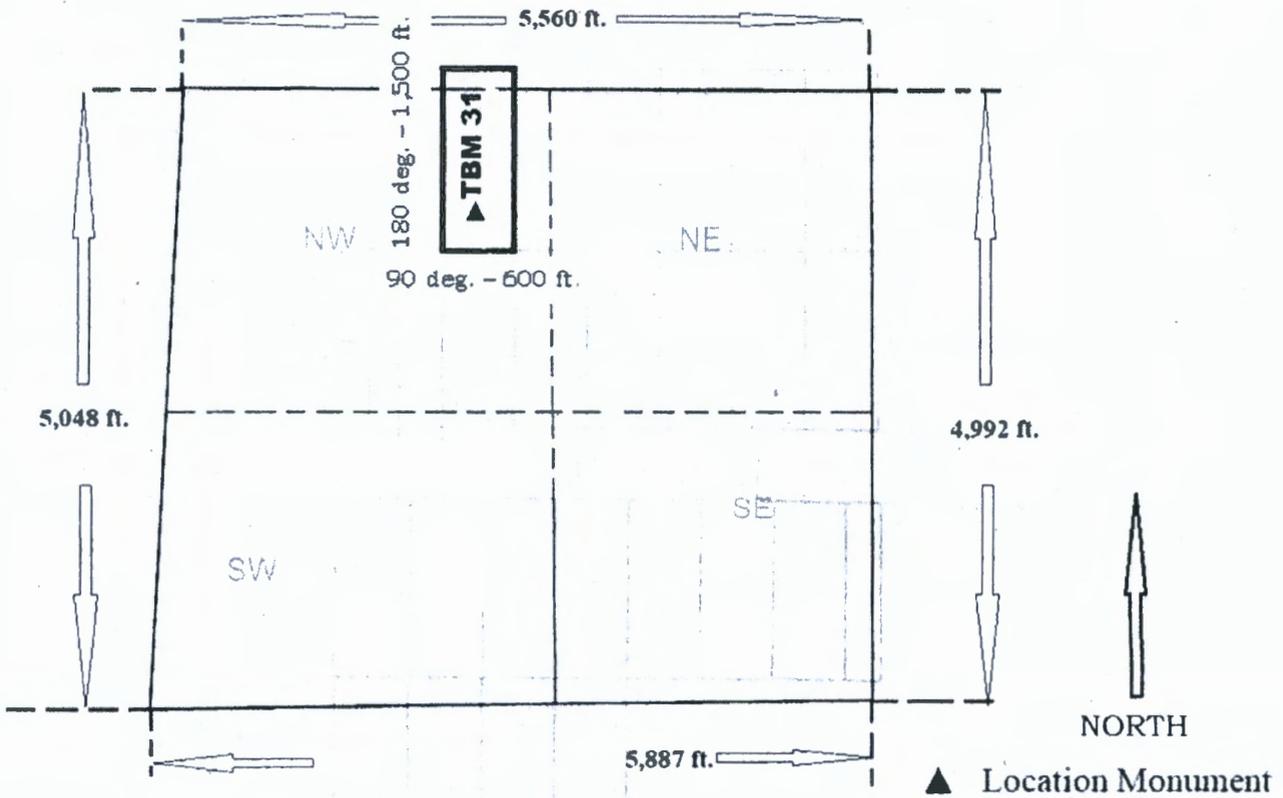
  
By Danny Sims, Agent for Locator  
3511 Camino del Rio South, Suite 403, San Diego, CA 92108



AMC461145

Mining Claim Map

Lode(x) Placer ( ) Millsite ( )



AMC461145

Scale: 1 inch = 1,500 feet

1. The above map depicts the TBM 31 mining claim, which is located in Section (s) 30 and 31 , Township 23N , Range 17W, Gila and Salt River Base and Meridian, Mohave County, Arizona. Total claim acreage 20.66
2. The type of corner and location monuments used are as follows: 2 inch x 2 inch x 5 foot wood posts.
3. The bearings and distances in azimuth degrees and feet between claim corners are depicted on the map.

RECEIVED  
 STATE OFFICE  
 2020 SEP 17 A 8:03  
 PHOENIX, ARIZONA

**FEE# 2020052482**

OFFICIAL RECORDS OF MOHAVE COUNTY  
KRISTI BLAIR, COUNTY RECORDER  
09/15/2020 08:53 AM Fee \$30.00  
PAGE: 1 of 2

**LOCATION NOTICE FOR LODE MINING CLAIM**

NOTICE IS HEREBY GIVEN that the TBM 32 lode mining claim has been located by Oro Golconda LLC, a Nevada limited liability company whose mailing address is 241 Ridge Street, Suite 210, Reno, Nevada 89501.

The general course of this claim is North-South and it is situated in Mohave County, Arizona.

This claim is 1,500 feet in length and 600 feet in width. 20.66 total claim acreage. This claim runs from the location monument on which this location notice is posted on the centerline of the claim approximately 500 feet in a north direction to the north end line and 1,000 feet in a south direction to the south end line.

This claim is marked by six monuments, one at each corner and one at the center of each end line of the claim.

The location monument on which this notice is posted is situated within Section 31, Township 23N, Range 17W, Gila Salt River Base and Meridian, Arizona and this claim encompasses portions of the following quarter section(s), section(s), Township(s) and Range(s) NE ¼ and NW ¼ Sec. 31 T23N R17W; SE ¼ and SW ¼ Sec. 30 T23N R17W Gila Salt River Base and Meridian, Arizona.

The locality of this claim with reference to some natural object or permanent monument and additional information (if any) concerning its locality are as follows: Location Monument is located 2,711 feet at a bearing of 263 degrees from the intersection of Sections 29, 30, 31 and 32 T23N R17W Gila Salt River Base and Meridian, Arizona. The above information is shown on the attached map.

The notice of location was posted on the claim and the claim was located on June 23, 2020.

Dated September 14, 2020

Oro Golconda LLC, Locator

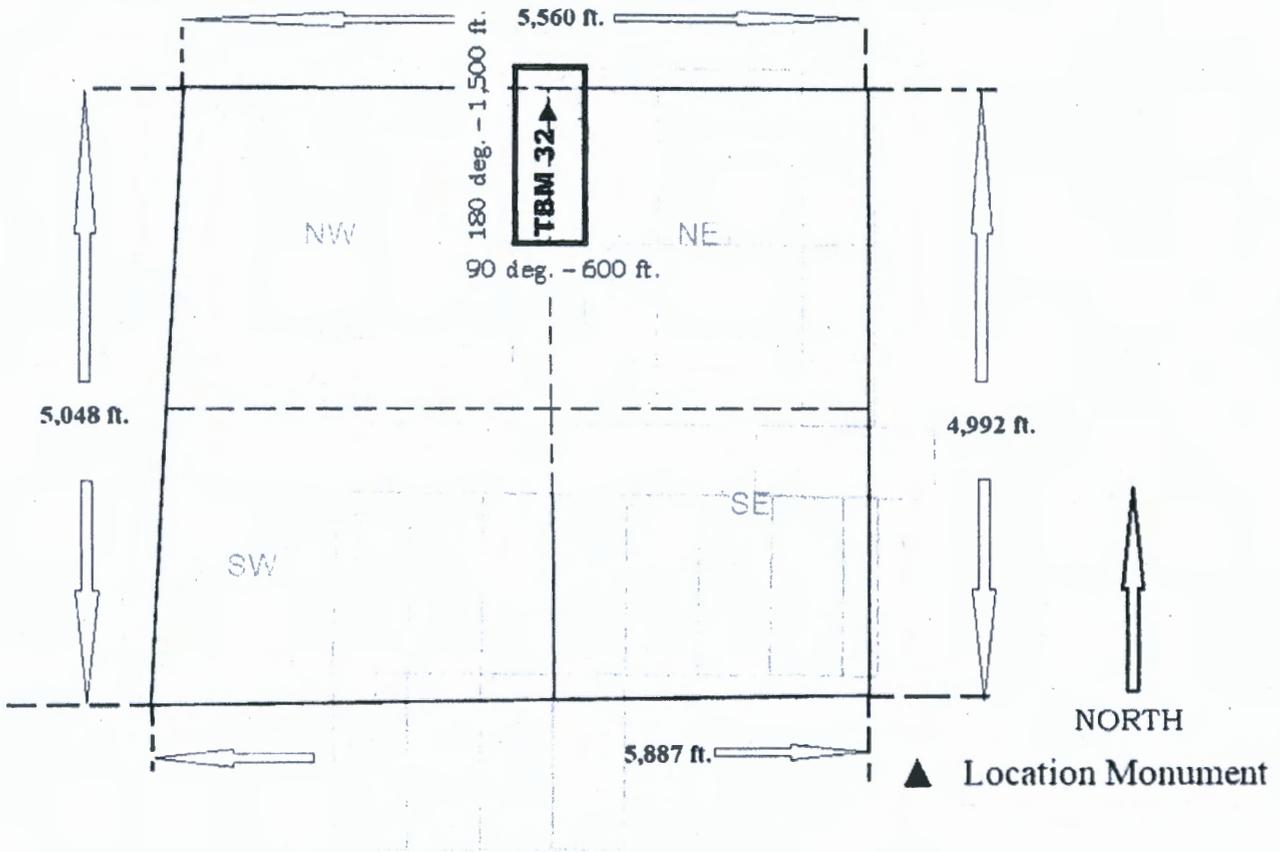
  
By Danny Sims, Agent for Locator  
3511 Camino del Rio South, Suite 403, San Diego, CA 92108

RECEIVED  
2020 SEP 17 A 8:03  
PHOENIX, ARIZONA  
COUNTY RECORDER

AMC461146

Mining Claim Map

Lode(x) Placer ( ) Millsite ( )



AHC461146

Scale: 1 inch = 1,500 feet

1. The above map depicts the TBM 32 mining claim, which is located in Section (s) 30 and 31, Township 23N, Range 17W, Gila and Salt River Base and Meridian, Mohave County, Arizona. Total claim acreage 20.66
2. The type of corner and location monuments used are as follows: 2 inch x 2 inch x 5 foot wood posts.
3. The bearings and distances in azimuth degrees and feet between claim corners are depicted on the map.

RECEIVED  
 DEPARTMENT OF  
 STATE OFFICE  
 2020 SEP 17 A 8:03  
 PHOENIX, ARIZONA

**FEE# 2020052480**

OFFICIAL RECORDS OF MOHAVE COUNTY  
KRISTI BLAIR, COUNTY RECORDER  
09/15/2020 08:52 AM Fee \$30.00  
PAGE: 1 of 2

**LOCATION NOTICE FOR LODE MINING CLAIM**

NOTICE IS HEREBY GIVEN that the TBM 33 lode mining claim has been located by Oro Golconda LLC, a Nevada limited liability company whose mailing address is 241 Ridge Street, Suite 210, Reno, Nevada 89501.

The general course of this claim is North-South and it is situated in Mohave County, Arizona.

RECEIVED  
2020 SEP 17 A 8:03  
PHOENIX, ARIZONA

This claim is 1,500 feet in length and 600 feet in width. 20.66 total claim acreage. This claim runs from the location monument on which this location notice is posted on the centerline of the claim approximately 590 feet in a north direction to the north end line and 910 feet in a south direction to the south end line.

This claim is marked by six monuments, one at each corner and one at the center of each end line of the claim.


The location monument on which this notice is posted is situated within Section 31, Township 23N, Range 17W, Gila Salt River Base and Meridian, Arizona and this claim encompasses portions of the following quarter section(s), section(s), Township(s) and Range(s) NE ¼ Sec. 31 T23N R17W; SE ¼ Sec. 30 T23N R17W Gila Salt River Base and Meridian, Arizona.

The locality of this claim with reference to some natural object or permanent monument and additional information (if any) concerning its locality are as follows: Location Monument is located 2,138 feet at a bearing of 259 degrees from the intersection of Sections 29, 30, 31 and 32 T23N R17W Gila Salt River Base and Meridian, Arizona. The above information is shown on the attached map.

The notice of location was posted on the claim and the claim was located on June 22, 2020.

Dated September 19, 2020

Oro Golconda LLC, Locator

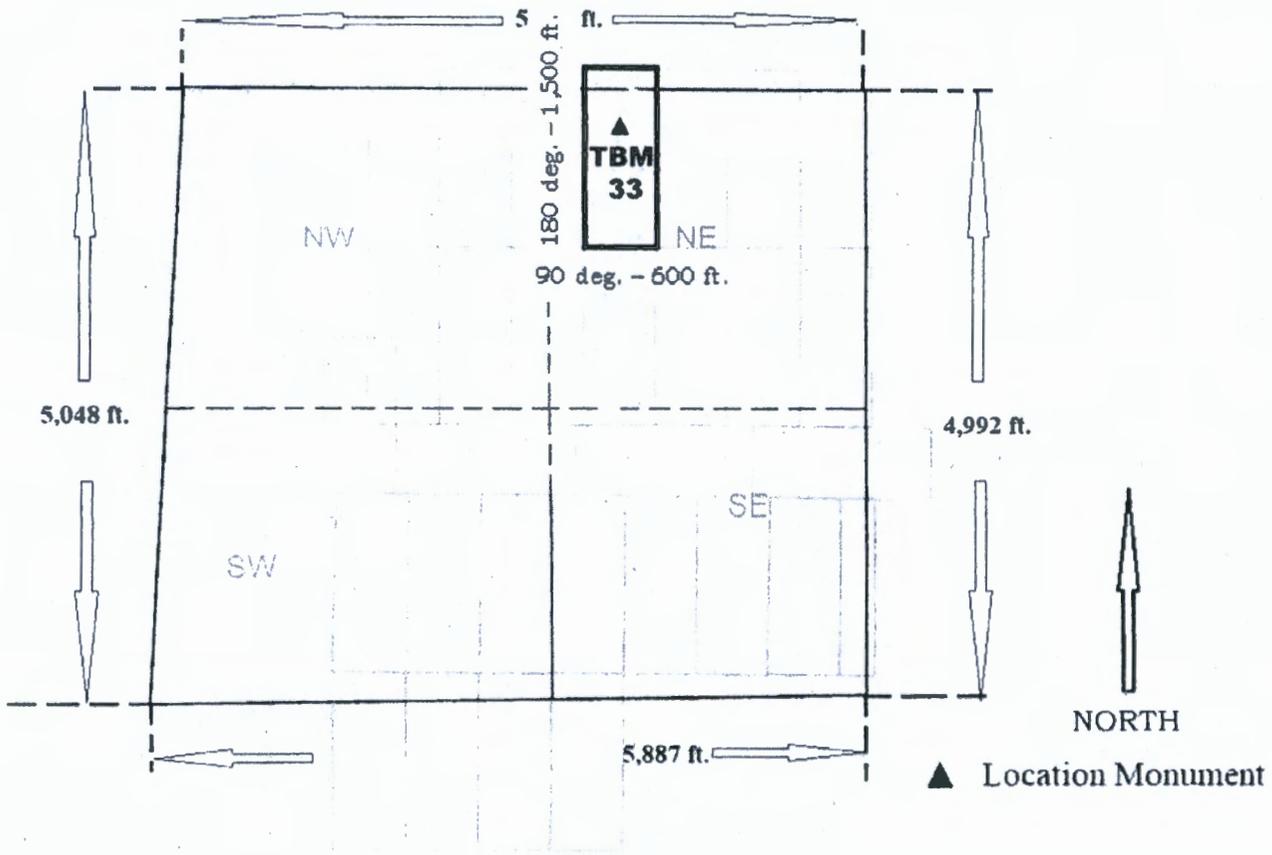
  
By Danny Sims, Agent for Locator

3511 Camino del Rio South, Suite 403, San Diego, CA 92108

AMC461147

Mining Claim Map

Lode(x) Placer ( ) Millsite ( )



Scale: 1 inch = 1,500 feet

1. The above map depicts the TBM 33 mining claim, which is located in Section (s) 30 and 31, Township 23N, Range 17W, Gila and Salt River Base and Meridian, Mohave County, Arizona. Total claim acreage 20.66
2. The type of corner and location monuments used are as follows: 2 inch x 2 inch x 5 foot wood posts.
3. The bearings and distances in azimuth degrees and feet between claim corners are depicted on the map.

RECEIVED  
BLM AZ STATE OFFICE  
2020 SEP 17 A 8:03  
PHOENIX, ARIZONA

**FEE# 2020052476**

OFFICIAL RECORDS OF MOHAVE COUNTY  
KRISTI BLAIR, COUNTY RECORDER  
09/15/2020 08:51 AM Fee \$30.00  
PAGE: 1 of 2

**LOCATION NOTICE FOR LODE MINING CLAIM**

NOTICE IS HEREBY GIVEN that the TBM 34 lode mining claim has been located by Oro Golconda LLC, a Nevada limited liability company whose mailing address is 241 Ridge Street, Suite 210, Reno, Nevada 89501.

The general course of this claim is North-South and it is situated in Mohave County, Arizona.

This claim is 1,500 feet in length and 600 feet in width. 20.66 total claim acreage. This claim runs from the location monument on which this location notice is posted on the centerline of the claim approximately 400 feet in a north direction to the north end line and 1,100 feet in a south direction to the south end line.

This claim is marked by six monuments, one at each corner and one at the center of each end line of the claim.

The location monument on which this notice is posted is situated within Section 31, Township 23N, Range 17W, Gila Salt River Base and Meridian, Arizona and this claim encompasses portions of the following quarter section(s), section(s), Township(s) and Range(s) NE ¼ Sec. 31 T23N R17W; SE ¼ Sec. 30 T23N R17W Gila Salt River Base and Meridian, Arizona.

The locality of this claim with reference to some natural object or permanent monument and additional information (if any) concerning its locality are as follows: Location Monument is located 1,506 feet at a bearing of 261 degrees from the intersection of Sections 29, 30, 31 and 32 T23N R17W Gila Salt River Base and Meridian, Arizona. The above information is shown on the attached map.

The notice of location was posted on the claim and the claim was located on June 22, 2020.

Dated September 14, 2020

Oro Golconda LLC, Locator

  
By Danny Sims, Agent for Locator

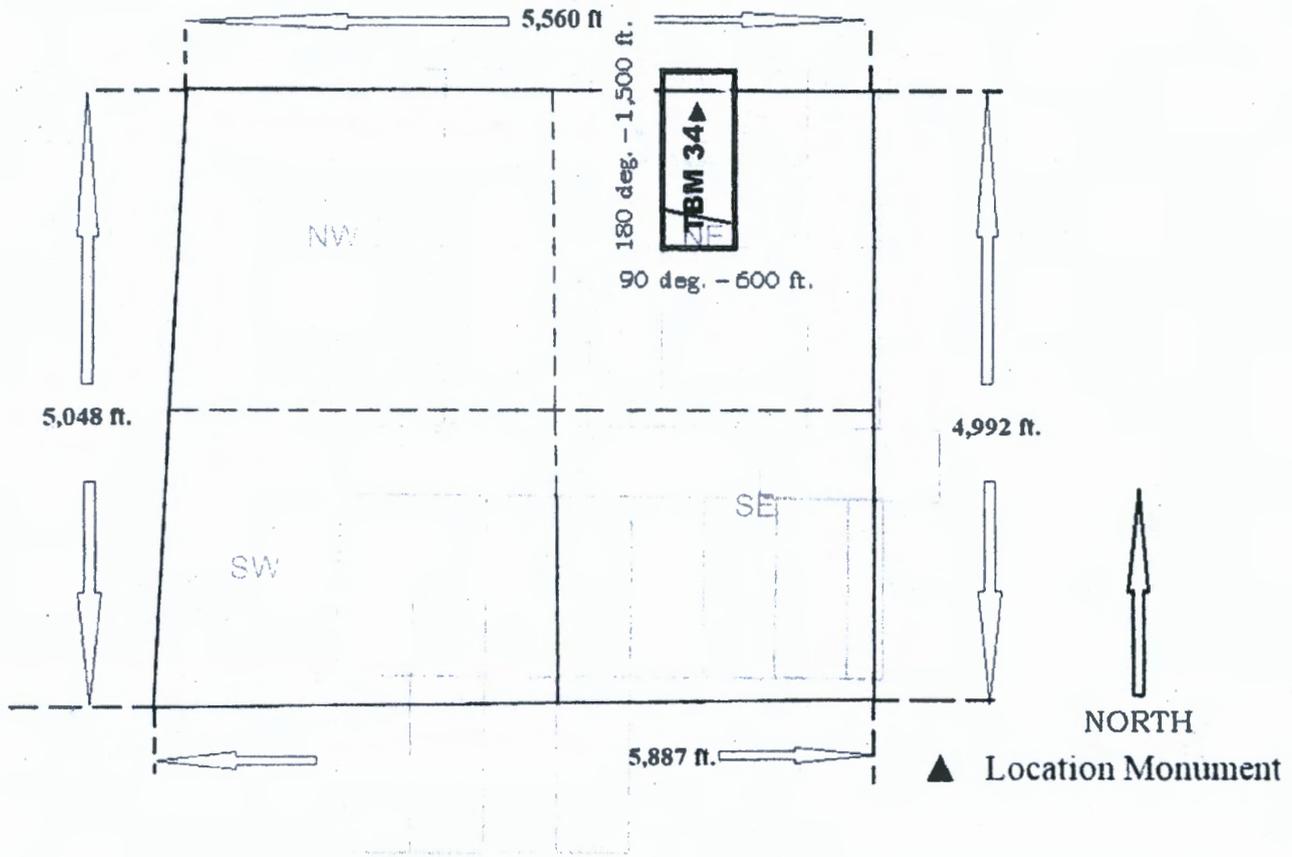
3511 Camino del Rio South, Suite 403, San Diego, CA 92108

RECEIVED  
2020 SEP 17 A 8:03  
PHOENIX, ARIZONA

AMC461148

Mining Claim Map

Lode(x) Placer ( ) Millsite ( )



AN0461148

Scale: 1 inch = 1,500 feet

1. The above map depicts the TBM 34 mining claim, which is located in Section (s) 30 and 31, Township 23N, Range 17W, Gila and Salt River Base and Meridian, Mohave County, Arizona. Total claim acreage 20.66
2. The type of corner and location monuments used are as follows: 2 inch x 2 inch x 5 foot wood posts.
3. The bearings and distances in azimuth degrees and feet between claim corners are depicted on the map.

RECEIVED  
 BLM STATE OFFICE  
 PHOENIX, ARIZONA  
 2020 SEP 17 A 8:03

**FEE# 2020052477**

OFFICIAL RECORDS OF MOHAVE COUNTY  
KRISTI BLAIR, COUNTY RECORDER  
09/15/2020 08:52 AM Fee \$30.00  
PAGE: 1 of 2

**LOCATION NOTICE FOR LODE MINING CLAIM**

NOTICE IS HEREBY GIVEN that the TBM 35 lode mining claim has been located by Oro Golconda LLC, a Nevada limited liability company whose mailing address is 241 Ridge Street, Suite 210, Reno, Nevada 89501.

The general course of this claim is North-South and it is situated in

Mohave County, Arizona.

This claim is 1,500 feet in length and 600 feet in width. 20.66 total claim acreage. This claim runs from the location monument on which this location notice is posted on the centerline of the claim approximately 220 feet in a north direction to the north end line and 1,280 feet in a south direction to the south end line.

This claim is marked by six monuments, one at each corner and one at the center of each end line of the claim.

The location monument on which this notice is posted is situated within Section 31, Township 23N, Range 17W, Gila Salt River Base and Meridian, Arizona and this claim encompasses portions of the following quarter section(s), section(s), Township(s) and Range(s) NE ¼ Sec. 31 T23N R17W; SE ¼ Sec. 30 T23N R17W Gila Salt River Base and Meridian, Arizona.


The locality of this claim with reference to some natural object or permanent monument and additional information (if any) concerning its locality are as follows: Location Monument is located 890 feet at a bearing of 267 degrees from the intersection of Sections 29, 30, 31 and 32 T23N R17W Gila Salt River Base and Meridian, Arizona. The above information is shown on the attached map.

The notice of location was posted on the claim and the claim was located on June 22, 2020.

Dated September 14, 2020

Oro Golconda LLC, Locator

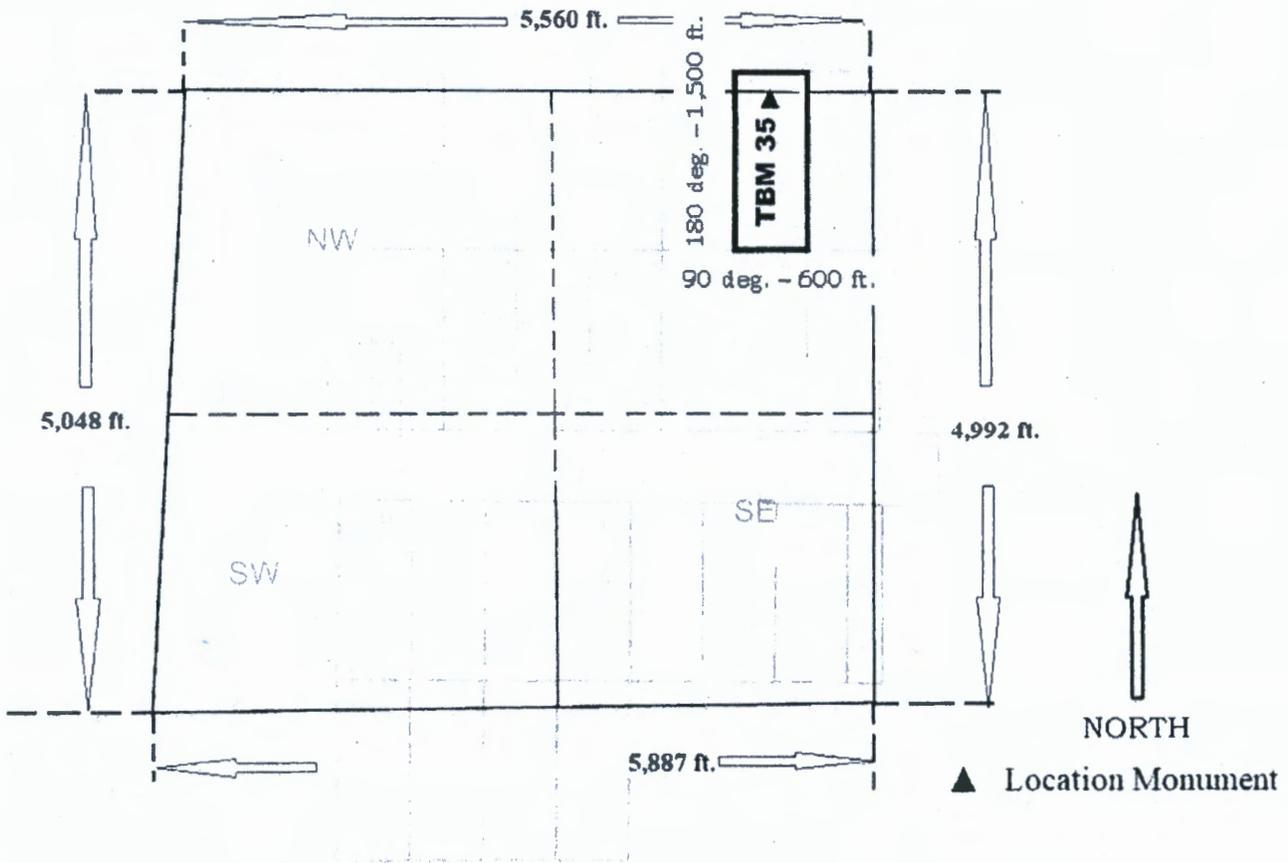
  
By Danny Sims, Agent for Locator  
3511 Camino del Rio South, Suite 403, San Diego, CA 92108



AHC461149

Mining Claim Map

Lode(x) Placer ( ) Millsite ( )



AMC461149

Scale: 1 inch = 1,500 feet

1. The above map depicts the TBM 35 mining claim, which is located in Section (s) 30 and 31, Township 23N, Range 17W, Gila and Salt River Base and Meridian, Mohave County, Arizona. Total claim acreage 20.66
2. The type of corner and location monuments used are as follows: 2 inch x 2 inch x 5 foot wood posts.
3. The bearings and distances in azimuth degrees and feet between claim corners are depicted on the map.

RECEIVED  
 CLM / STATE OFFICE  
 2020 SEP 17 A 8:03  
 PUEBLO, ARIZONA

**FEE# 2020052478**

OFFICIAL RECORDS OF MOHAVE COUNTY  
KRISTI BLAIR, COUNTY RECORDER  
09/15/2020 08:52 AM Fee \$30.00  
PAGE: 1 of 2

**LOCATION NOTICE FOR LODE MINING CLAIM**

NOTICE IS HEREBY GIVEN that the TBM 36 lode mining claim has been located by Oro Golconda LLC, a Nevada limited liability company whose mailing address is 241 Ridge Street, Suite 210, Reno, Nevada 89501.

The general course of this claim is North-South and it is situated in Mohave County, Arizona.

This claim is 1,500 feet in length and 600 feet in width. 20.66 total claim acreage. This claim runs from the location monument on which this location notice is posted on the centerline of the claim approximately 370 feet in a north direction to the north end line and 1,130 feet in a south direction to the south end line.

This claim is marked by six monuments, one at each corner and one at the center of each end line of the claim.


The location monument on which this notice is posted is situated within Section 31, Township 23N, Range 17W, Gila Salt River Base and Meridian, Arizona and this claim encompasses portions of the following quarter section(s), section(s), Township(s) and Range(s) NE ¼ Sec. 31 T23N R17W; SE ¼ Sec. 30 T23N R17W Gila Salt River Base and Meridian, Arizona.

The locality of this claim with reference to some natural object or permanent monument and additional information (if any) concerning its locality are as follows: Location Monument is located 376 feet at a bearing of 235 degrees from the intersection of Sections 29, 30, 31 and 32 T23N R17W Gila Salt River Base and Meridian, Arizona. The above information is shown on the attached map.

The notice of location was posted on the claim and the claim was located on June 22, 2020.

Dated September 14, 2020

Oro Golconda LLC, Locator

  
By Danny Sims, Agent for Locator

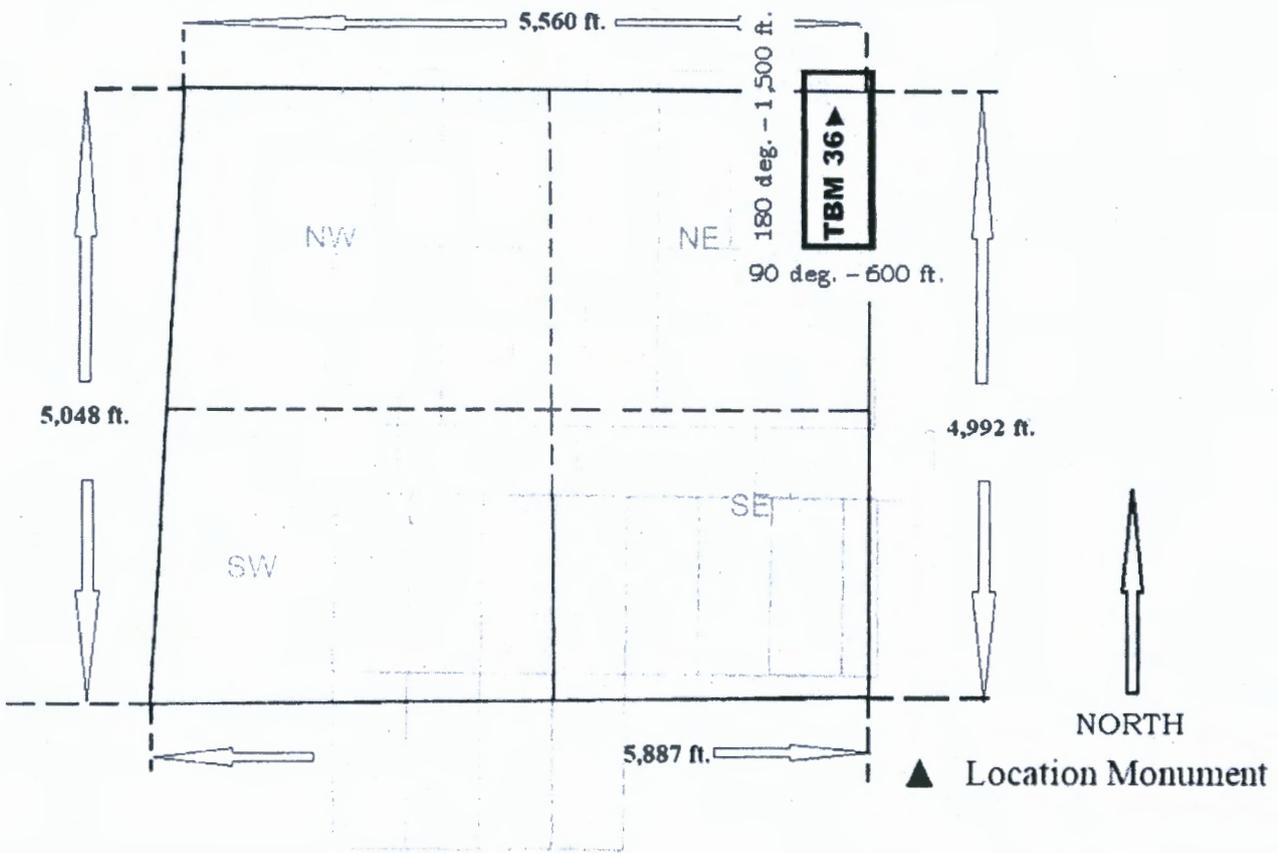
3511 Camino del Rio South, Suite 403, San Diego, CA 92108

RECEIVED  
RIM AND STATE OFFICE  
2020 SEP 17 A 8:03  
PHOENIX, ARIZONA

AMC461150

Mining Claim Map

Lode(x) Placer ( ) Millsite ( )



Scale: 1 inch = 1,500 feet

1. The above map depicts the TBM 36 mining claim, which is located in Section (s) 30 and 31 , Township 23N , Range 17W, Gila and Salt River Base and Meridian, Mohave County, Arizona. Total claim acreage 20.66
2. The type of corner and location monuments used are as follows: 2 inch x 2 inch x 5 foot wood posts.
3. The bearings and distances in azimuth degrees and feet between claim corners are depicted on the map.

AHC461150

RECEIVED  
 BLM STATE OFFICE  
 PHOENIX, ARIZONA  
 2020 SEP 17 A 8:03

**FEE# 2020052475**

OFFICIAL RECORDS OF MOHAVE COUNTY  
KRISTI BLAIR, COUNTY RECORDER  
09/15/2020 08:51 AM Fee \$30.00  
PAGE: 1 of 2

**LOCATION NOTICE FOR LODE MINING CLAIM**

NOTICE IS HEREBY GIVEN that the TBM 37 lode mining claim has been located by Oro Golconda LLC, a Nevada limited liability company whose mailing address is 241 Ridge Street, Suite 210, Reno, Nevada 89501.

The general course of this claim is North-South and it is situated in Mohave County, Arizona.

RECEIVED  
MAY 17 2020  
2020 SEP 17 A 8:04  
PHOENIX, ARIZONA

This claim is 1,500 feet in length and 600 feet in width. 20.66 total claim acreage. This claim runs from the location monument on which this location notice is posted on the centerline of the claim approximately 415 feet in a north direction to the north end line and 1,085 feet in a south direction to the south end line.

This claim is marked by six monuments, one at each corner and one at the center of each end line of the claim.


The location monument on which this notice is posted is situated within Section 31, Township 23N, Range 17W, Gila Salt River Base and Meridian, Arizona and this claim encompasses portions of the following quarter section(s), section(s), Township(s) and Range(s) NW ¼ and SW ¼ Sec. 31 T23N R17W Gila Salt River Base and Meridian, Arizona.

The locality of this claim with reference to some natural object or permanent monument and additional information (if any) concerning its locality are as follows: Location Monument is located 3,685 feet at a bearing of 243 degrees from the intersection of Sections 29, 30, 31 and 32 T23N R17W Gila Salt River Base and Meridian, Arizona. The above information is shown on the attached map.

The notice of location was posted on the claim and the claim was located on June 21, 2020.

Dated September 14, 2020

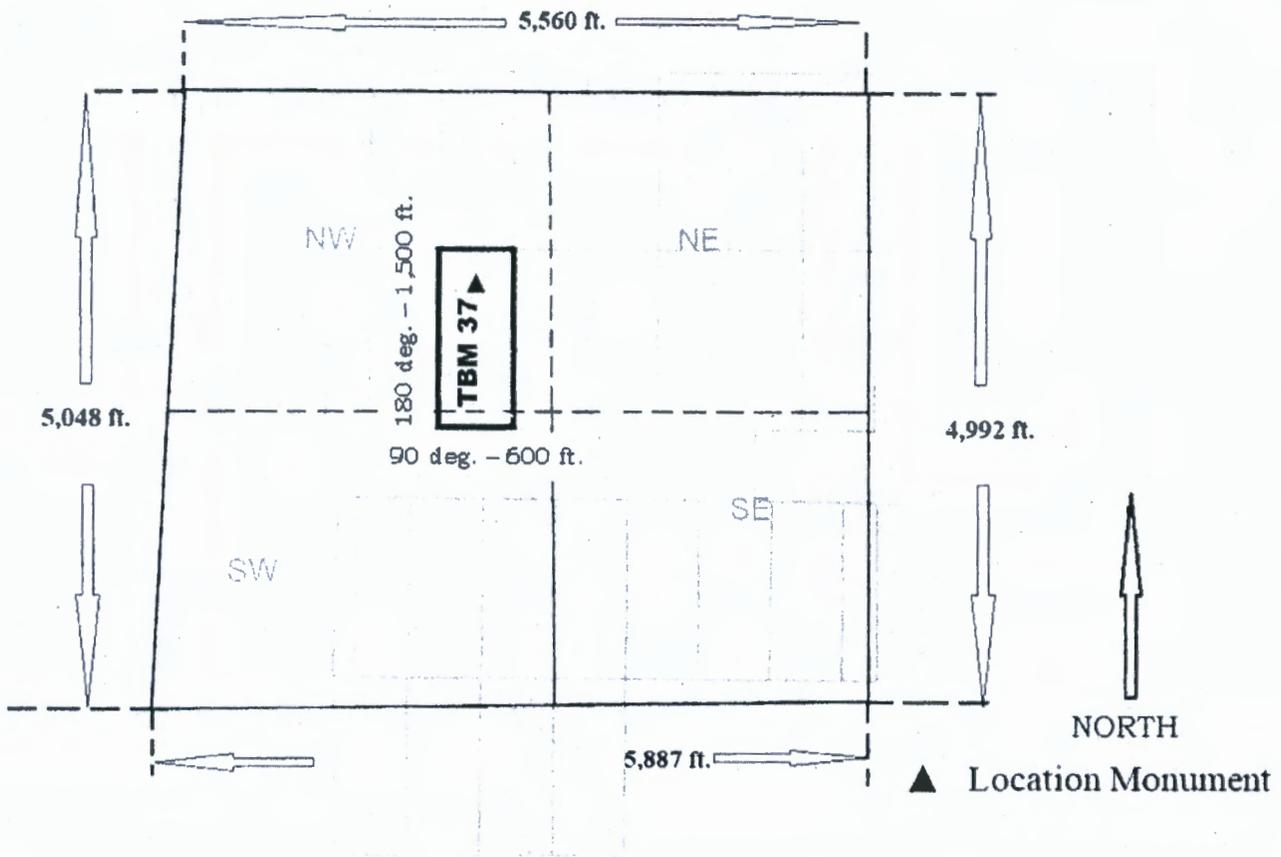
Oro Golconda LLC, Locator

  
By Danny Sims, Agent for Locator  
3511 Camino del Rio South, Suite 403, San Diego, CA 92108

AMC461151

Mining Claim Map

Lode(x) Placer ( ) Millsite ( )



ANCI 6151

Scale: 1 inch = 1,500 feet

1. The above map depicts the TBM 37 mining claim, which is located in Section (s) 31, Township 23N, Range 17W, Gila and Salt River Base and Meridian, Mohave County, Arizona. Total claim acreage 20.66
2. The type of corner and location monuments used are as follows: 2 inch x 2 inch x 5 foot wood posts.
3. The bearings and distances in azimuth degrees and feet between claim corners are depicted on the map.

RECEIVED  
 BLM  
 STATE OFFICE  
 PHOENIX, ARIZONA  
 2020 SEP 17 A 8:04


**FEE# 2020052474**

OFFICIAL RECORDS OF MOHAVE COUNTY  
KRISTI BLAIR, COUNTY RECORDER  
09/15/2020 08:50 AM Fee \$30.00  
PAGE: 1 of 2

**LOCATION NOTICE FOR LODE MINING CLAIM**

NOTICE IS HEREBY GIVEN that the TBM 38 lode mining claim has been located by Oro Golconda LLC, a Nevada limited liability company whose mailing address is 241 Ridge Street, Suite 210, Reno, Nevada 89501.

The general course of this claim is North-South and it is situated in Mohave County, Arizona.



This claim is 1,500 feet in length and 600 feet in width. 20.66 total claim acreage. This claim runs from the location monument on which this location notice is posted on the centerline of the claim approximately 1,260 feet in a north direction to the north end line and 240 feet in a south direction to the south end line.

This claim is marked by six monuments, one at each corner and one at the center of each end line of the claim.

The location monument on which this notice is posted is situated within Section 31, Township 23N, Range 17W, Gila Salt River Base and Meridian, Arizona and this claim encompasses portions of the following quarter section(s), section(s), Township(s) and Range(s) NW ¼, NE ¼, SE ¼ and SW ¼ Sec. 31 T23N R17W Gila Salt River Base and Meridian, Arizona.

The locality of this claim with reference to some natural object or permanent monument and additional information (if any) concerning its locality are as follows: Location Monument is located 3,724 feet at a bearing of 226 degrees from the intersection of Sections 29, 30, 31 and 32 T23N R17W Gila Salt River Base and Meridian, Arizona. The above information is shown on the attached map.

The notice of location was posted on the claim and the claim was located on June 21, 2020.

Dated September 14, 2020

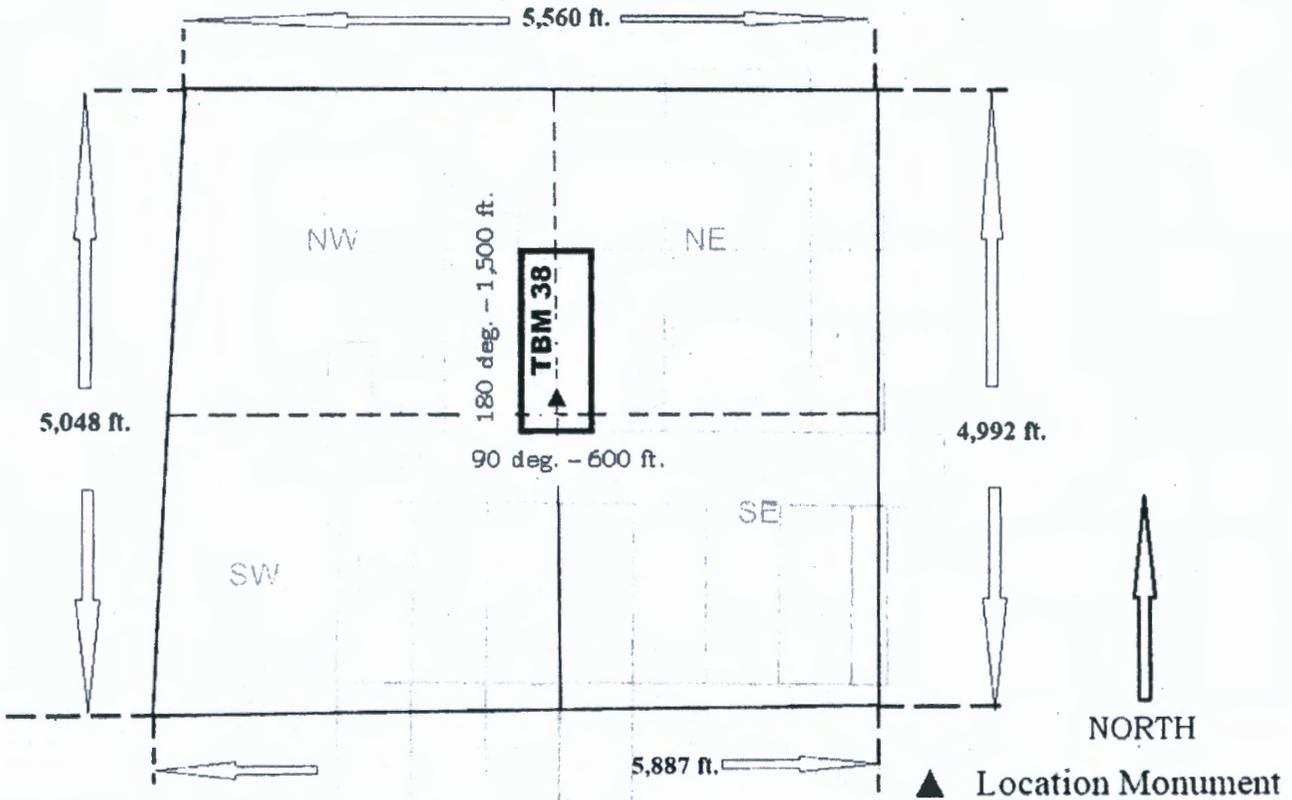
Oro Golconda LLC, Locator

  
By Danny Sims, Agent for Locator  
3511 Camino del Rio South, Suite 403, San Diego, CA 92108

AMC461152

Mining Claim Map

Lode(x) Placer ( ) Millsite ( )



ANCL461152

Scale: 1 inch = 1,500 feet

1. The above map depicts the TBM 38 mining claim, which is located in Section (s) 31, Township 23N, Range 17W, Gila and Salt River Base and Meridian, Mohave County, Arizona. Total claim acreage 20.66
2. The type of corner and location monuments used are as follows: 2 inch x 2 inch x 5 foot wood posts.
3. The bearings and distances in azimuth degrees and feet between claim corners are depicted on the map.

RECEIVED  
 BLM ARIZONA STATE OFFICE  
 PHOENIX, ARIZONA  
 2020 SEP 17 A 8:04

**FEE# 2020052473**

OFFICIAL RECORDS OF MOHAVE COUNTY  
KRISTI BLAIR, COUNTY RECORDER  
09/15/2020 08:50 AM Fee \$30.00  
PAGE: 1 of 2

**LOCATION NOTICE FOR LODE MINING CLAIM**

NOTICE IS HEREBY GIVEN that the TBM 39 lode mining claim has been located by Oro Golconda LLC, a Nevada limited liability company whose mailing address is 241 Ridge Street, Suite 210, Reno, Nevada 89501.

The general course of this claim is North-South and it is situated in Mohave County, Arizona.

This claim is 1,500 feet in length and 600 feet in width. 20.66 total claim acreage. This claim runs from the location monument on which this location notice is posted on the centerline of the claim approximately 160 feet in a north direction to the north end line and 1,340 feet in a south direction to the south end line.

This claim is marked by six monuments, one at each corner and one at the center of each end line of the claim.

The location monument on which this notice is posted is situated within Section 31, Township 23N, Range 17W, Gila Salt River Base and Meridian, Arizona and this claim encompasses portions of the following quarter section(s), section(s), Township(s) and Range(s) NE ¼, and SE ¼ Sec. 31 T23N R17W Gila Salt River Base and Meridian, Arizona.

The locality of this claim with reference to some natural object or permanent monument and additional information (if any) concerning its locality are as follows: Location Monument is located 3,350 feet at a bearing of 218 degrees from the intersection of Sections 29, 30, 31 and 32 T23N R17W Gila Salt River Base and Meridian, Arizona. The above information is shown on the attached map.

The notice of location was posted on the claim and the claim was located on June 21, 2020.

Dated September 14, 2020

Oro Golconda LLC, Locator

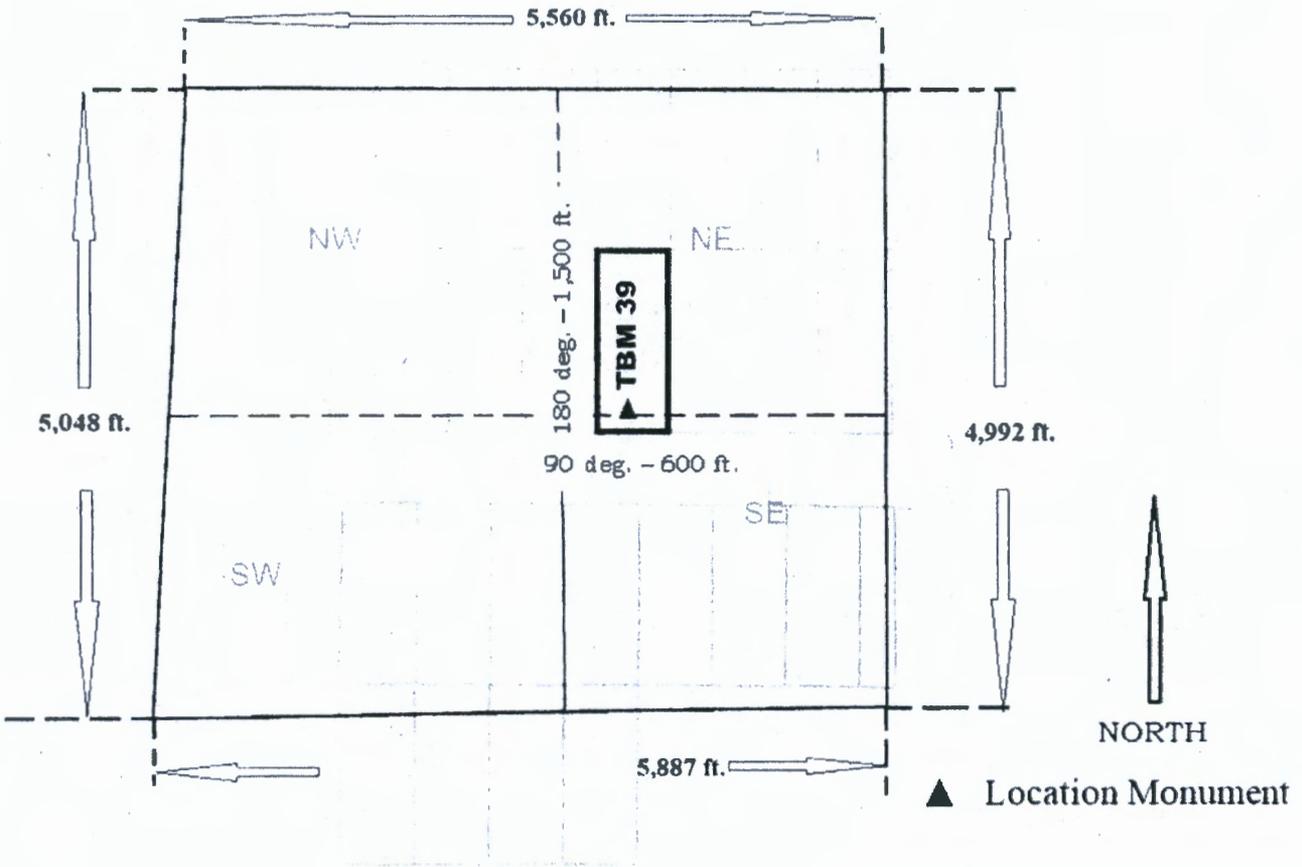
  
By Danny Sims, Agent for Locator  
3511 Camino del Rio South, Suite 403, San Diego, CA 92108

RECEIVED  
2020 SEP 17 A 8:04  
PHOENIX, ARIZONA

AMC461153

Mining Claim Map

Lode(x) Placer ( ) Millsite ( )



Scale: 1 inch = 1,500 feet

1. The above map depicts the TBM 39 mining claim, which is located in Section (s) 31, Township 23N, Range 17W, Gila and Salt River Base and Meridian, Mohave County, Arizona. Total claim acreage 20.66
2. The type of corner and location monuments used are as follows: 2 inch x 2 inch x 5 foot wood posts.
3. The bearings and distances in azimuth degrees and feet between claim corners are depicted on the map.

AH0461153

RECEIVED  
 BLM A STATE OFFICE  
 2020 SEP 17 A 8:04  
 PHOENIX, ARIZONA

**FEE# 2020052472**

OFFICIAL RECORDS OF MOHAVE COUNTY  
KRISTI BLAIR, COUNTY RECORDER  
09/15/2020 08:49 AM Fee \$30.00  
PAGE: 1 of 2

**LOCATION NOTICE FOR LODE MINING CLAIM**

NOTICE IS HEREBY GIVEN that the TBM 40 lode mining claim has been located by Oro Golconda LLC, a Nevada limited liability company whose mailing address is 241 Ridge Street, Suite 210, Reno, Nevada 89501.

The general course of this claim is North-South and it is situated in Mohave County, Arizona.

This claim is 1,500 feet in length and 600 feet in width. 20.66 total claim acreage. This claim runs from the location monument on which this location notice is posted on the centerline of the claim approximately 655 feet in a north direction to the north end line and 845 feet in a south direction to the south end line.

This claim is marked by six monuments, one at each corner and one at the center of each end line of the claim.

The location monument on which this notice is posted is situated within Section 31, Township 23N, Range 17W, Gila Salt River Base and Meridian, Arizona and this claim encompasses portions of the following quarter section(s), section(s), Township(s) and Range(s) NE ¼, and SE ¼ Sec. 31 T23N R17W Gila Salt River Base and Meridian, Arizona.


The locality of this claim with reference to some natural object or permanent monument and additional information (if any) concerning its locality are as follows: Location Monument is located 2,590 feet at a bearing of 216 degrees from the intersection of Sections 29, 30, 31 and 32 T23N R17W Gila Salt River Base and Meridian, Arizona. The above information is shown on the attached map.

The notice of location was posted on the claim and the claim was located on June 21, 2020.

Dated September 14, 2020

Oro Golconda LLC, Locator

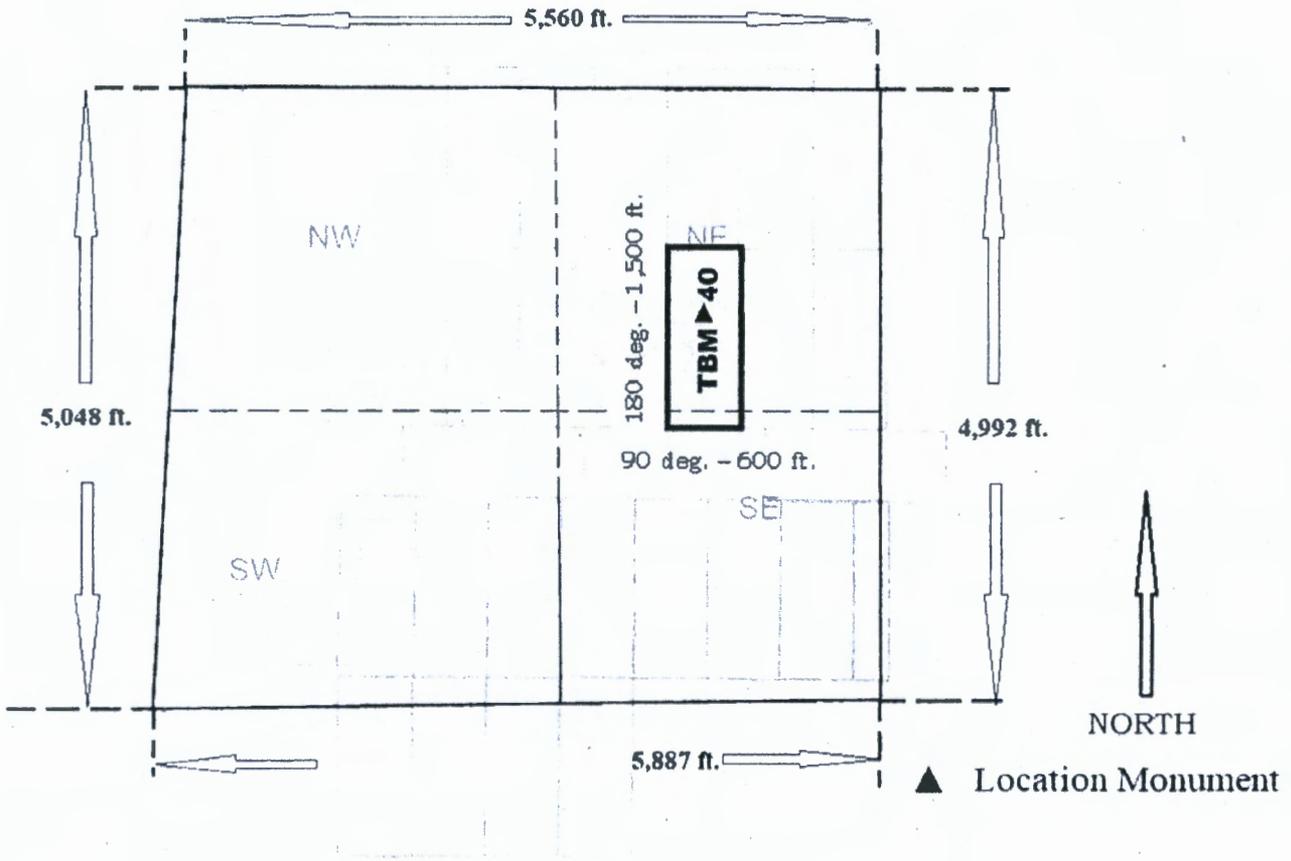
  
By Danny Sims, Agent for Locator  
3511 Camino del Rio South, Suite 403, San Diego, CA 92108



AMC461154

Mining Claim Map

Lode(x) Placer ( ) Millsite ( )



AMC461154

Scale: 1 inch = 1,500 feet

1. The above map depicts the TBM 40 mining claim, which is located in Section (s) 31, Township 23N, Range 17W, Gila and Salt River Base and Meridian, Mohave County, Arizona. Total claim acreage 20.66
2. The type of corner and location monuments used are as follows: 2 inch x 2 inch x 5 foot wood posts
3. The bearings and distances in azimuth degrees and feet between claim corners are depicted on the map.

RECEIVED  
 BLM STATE OFFICE  
 PHOENIX, ARIZONA  
 2020 SEP 17 A 8:04


**FEE# 2020052471**

OFFICIAL RECORDS OF MOHAVE COUNTY  
KRISTI BLAIR, COUNTY RECORDER  
09/15/2020 08:49 AM Fee \$30.00  
PAGE: 1 of 2

**LOCATION NOTICE FOR LODE MINING CLAIM**

NOTICE IS HEREBY GIVEN that the TBM 41 lode mining claim has been located by Oro Golconda LLC, a Nevada limited liability company whose mailing address is 241 Ridge Street, Suite 210, Reno, Nevada 89501.

The general course of this claim is North-South and it is situated in Mohave County, Arizona.



This claim is 1,500 feet in length and 600 feet in width. 20.66 total claim acreage. This claim runs from the location monument on which this location notice is posted on the centerline of the claim approximately 690 feet in a north direction to the north end line and 810 feet in a south direction to the south end line.

This claim is marked by six monuments, one at each corner and one at the center of each end line of the claim.

The location monument on which this notice is posted is situated within Section 31, Township 23N, Range 17W, Gila Salt River Base and Meridian, Arizona and this claim encompasses portions of the following quarter section(s), section(s), Township(s) and Range(s) NE ¼, and SE ¼ Sec. 31 T23N R17W Gila Salt River Base and Meridian, Arizona.

The locality of this claim with reference to some natural object or permanent monument and additional information (if any) concerning its locality are as follows: Location Monument is located 2,170 feet at a bearing of 204 degrees from the intersection of Sections 29, 30, 31 and 32 T23N R17W Gila Salt River Base and Meridian, Arizona. The above information is shown on the attached map.

The notice of location was posted on the claim and the claim was located on June 21, 2020.

Dated September 14, 2020

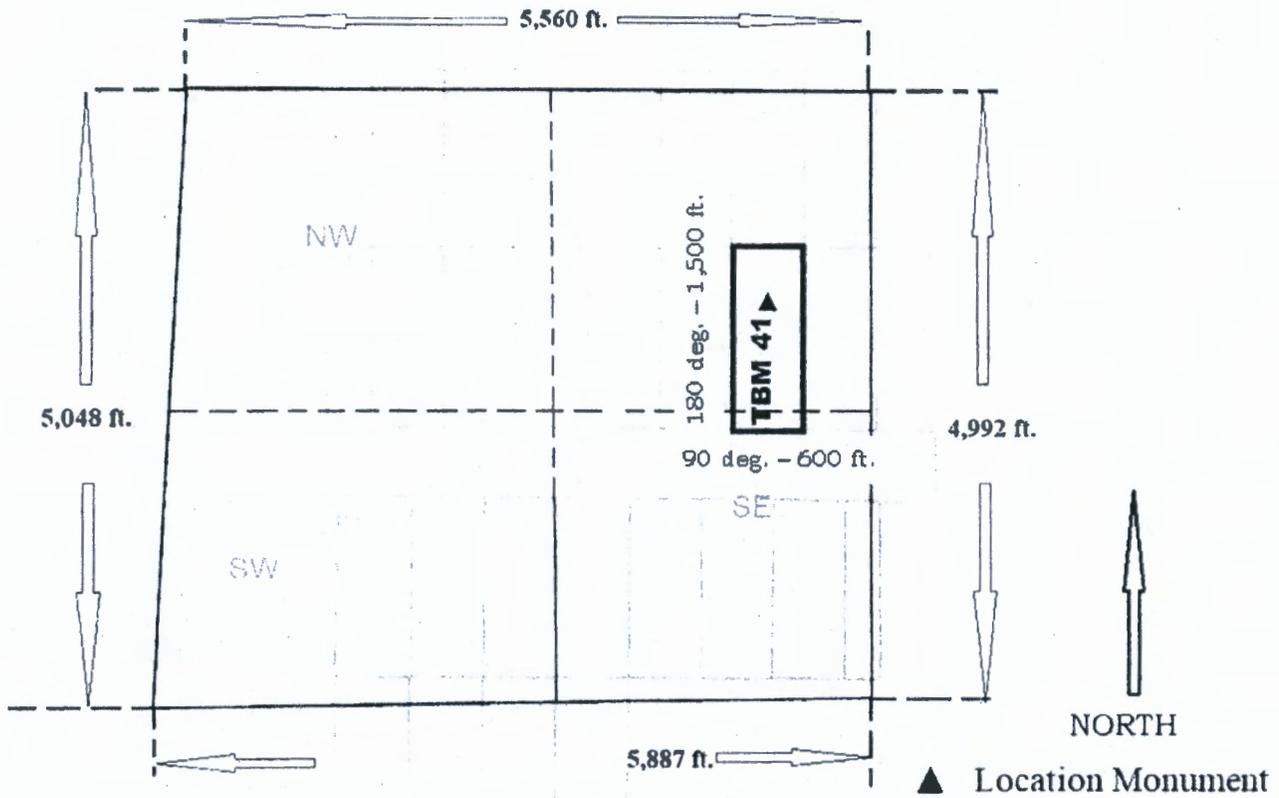
Oro Golconda LLC, Locator

  
By Danny Sims, Agent for Locator  
3511 Camino del Rio South, Suite 403, San Diego, CA 92108

AMC46155

Mining Claim Map

Lode(x) Placer ( ) Millsite ( )



AN0461155

Scale: 1 inch = 1,500 feet

1. The above map depicts the TBM 41 mining claim, which is located in Section (s) 31, Township 23N, Range, 17W, Gila and Salt River Base and Meridian, Mohave County, Arizona. Total claim acreage 20.66
2. The type of corner and location monuments used are as follows: 2 inch x 2 inch x 5 foot wood posts.
3. The bearings and distances in azimuth degrees and feet between claim corners are depicted the map.

RECEIVED  
BLM AZ STATE OFFICE  
2020 SEP 17 A 8:04  
PHOENIX, ARIZONA

**FEE# 2020052470**

OFFICIAL RECORDS OF MOHAVE COUNTY  
KRISTI BLAIR, COUNTY RECORDER  
09/15/2020 08:48 AM Fee \$30.00  
PAGE: 1 of 2

**LOCATION NOTICE FOR LODE MINING CLAIM**

NOTICE IS HEREBY GIVEN that the TBM 42 lode mining claim has been located by Oro Golconda LLC, a Nevada limited liability company whose mailing address is 241 Ridge Street, Suite 210, Reno, Nevada 89501.

The general course of this claim is North-South and it is situated in

Mohave County, Arizona.

This claim is 1,500 feet in length and 600 feet in width. 20.66 total claim acreage. This claim runs from the location monument on which this location notice is posted on the centerline of the claim approximately 1,195 feet in a north direction to the north end line and 305 feet in a south direction to the south end line.

This claim is marked by six monuments, one at each corner and one at the center of each end line of the claim.

The location monument on which this notice is posted is situated within Section 31, Township 23N, Range 17W, Gila Salt River Base and Meridian, Arizona and this claim encompasses portions of the following quarter section(s), section(s), Township(s) and Range(s) NE ¼, and SE ¼ Sec. 31 T23N R17W Gila Salt River Base and Meridian, Arizona.

The locality of this claim with reference to some natural object or permanent monument and additional information (if any) concerning its locality are as follows: Location Monument is located 2,500 feet at a bearing of 187 degrees from the intersection of Sections 29, 30, 31 and 32 T23N R17W Gila Salt River Base and Meridian, Arizona. The above information is shown on the attached map.

The notice of location was posted on the claim and the claim was located on June 21, 2020.

Dated September 14, 2020

Oro Golconda LLC, Locator

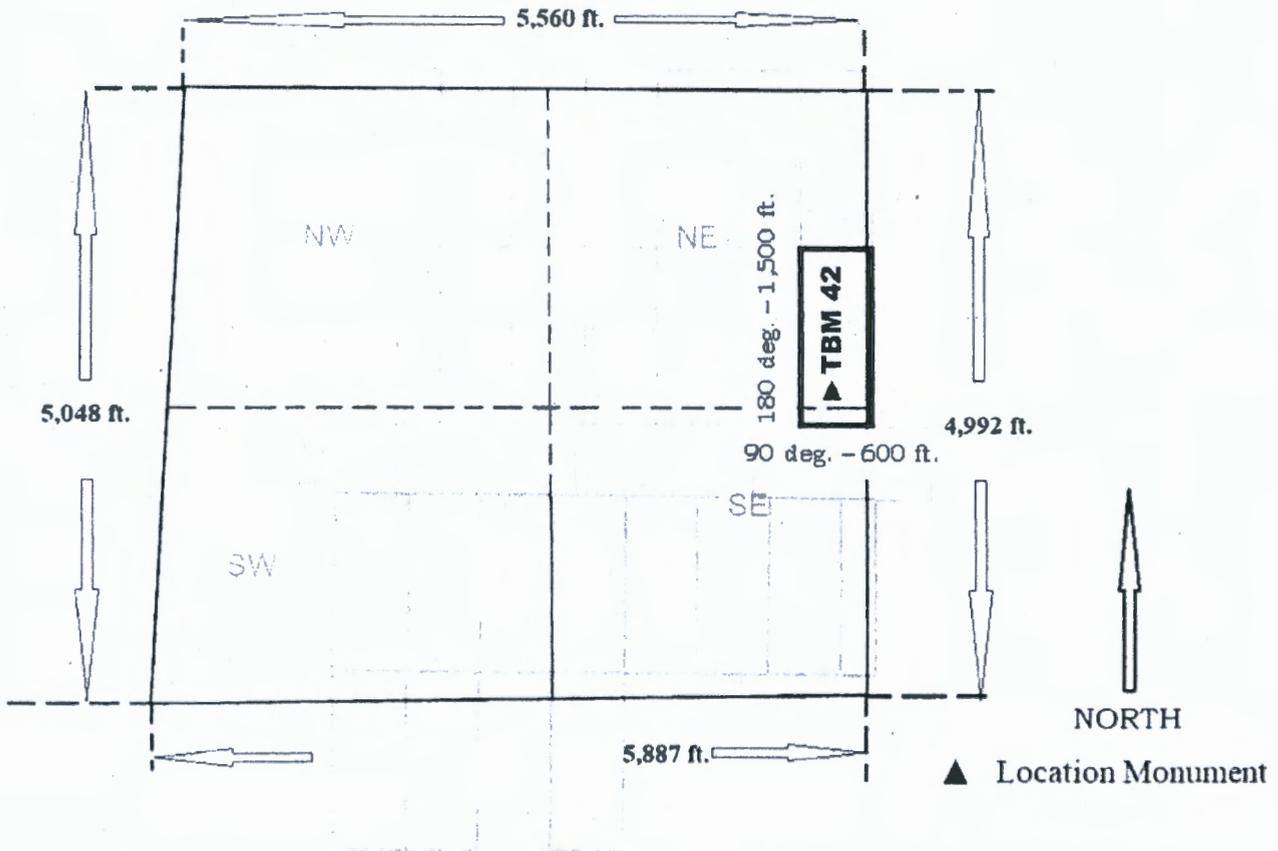
  
By Danny Sims, Agent for Locator  
3511 Camino del Rio South, Suite 403, San Diego, CA 92108

RECEIVED  
2020 SEP 17 A 8:05  
PHOENIX, ARIZONA

AMC461156

Mining Claim Map

Lode(x) Placer ( ) Millsite ( )



AMC461156

Scale: 1 inch = 1,500 feet

1. The above map depicts the TBM 42 mining claim, which is located in Section (s) 31, Township 23N, Range 17W, Gila and Salt River Base and Meridian, Mohave County, Arizona. Total claim acreage 20.66
2. The type of corner and location monuments used are as follows: 2 inch x 2 inch x 5 foot wood posts.
3. The bearings and distances in azimuth degrees and feet between claim corners are depicted on the map.

RECEIVED  
BLM STATE OFFICE  
PHOENIX, ARIZONA  
2020 SEP 17 A 8:05

**FEE# 2020052469**

OFFICIAL RECORDS OF MOHAVE COUNTY  
KRISTI BLAIR, COUNTY RECORDER  
09/15/2020 08:48 AM Fee \$30.00  
PAGE: 1 of 2

**LOCATION NOTICE FOR LODE MINING CLAIM**

NOTICE IS HEREBY GIVEN that the TBM 43 lode mining claim has been located by Oro Golconda LLC, a Nevada limited liability company whose mailing address is 241 Ridge Street, Suite 210, Reno, Nevada 89501.

The general course of this claim is North-South and it is situated in

Mohave County, Arizona.

This claim is 1,500 feet in length and 600 feet in width. 20.66 total claim acreage. This claim runs from the location monument on which this location notice is posted on the centerline of the claim approximately 1,095 feet in a north direction to the north end line and 405 feet in a south direction to the south end line.

This claim is marked by six monuments, one at each corner and one at the center of each end line of the claim.

The location monument on which this notice is posted is situated within Section 31, Township 23N, Range 17W, Gila Salt River Base and Meridian, Arizona and this claim encompasses portions of the following quarter section(s), section(s), Township(s) and Range(s) NW ¼ and SW ¼ Sec. 31 T23N R17W Gila Salt River Base and Meridian, Arizona.


The locality of this claim with reference to some natural object or permanent monument and additional information (if any) concerning its locality are as follows: Location Monument is located 4,536 feet at a bearing of 238 degrees from the intersection of Sections 29, 30, 31 and 32 T23N R17W Gila Salt River Base and Meridian, Arizona. The above information is shown on the attached map.

The notice of location was posted on the claim and the claim was located on June 21, 2020.

Dated September 14, 2020

Oro Golconda LLC, Locator

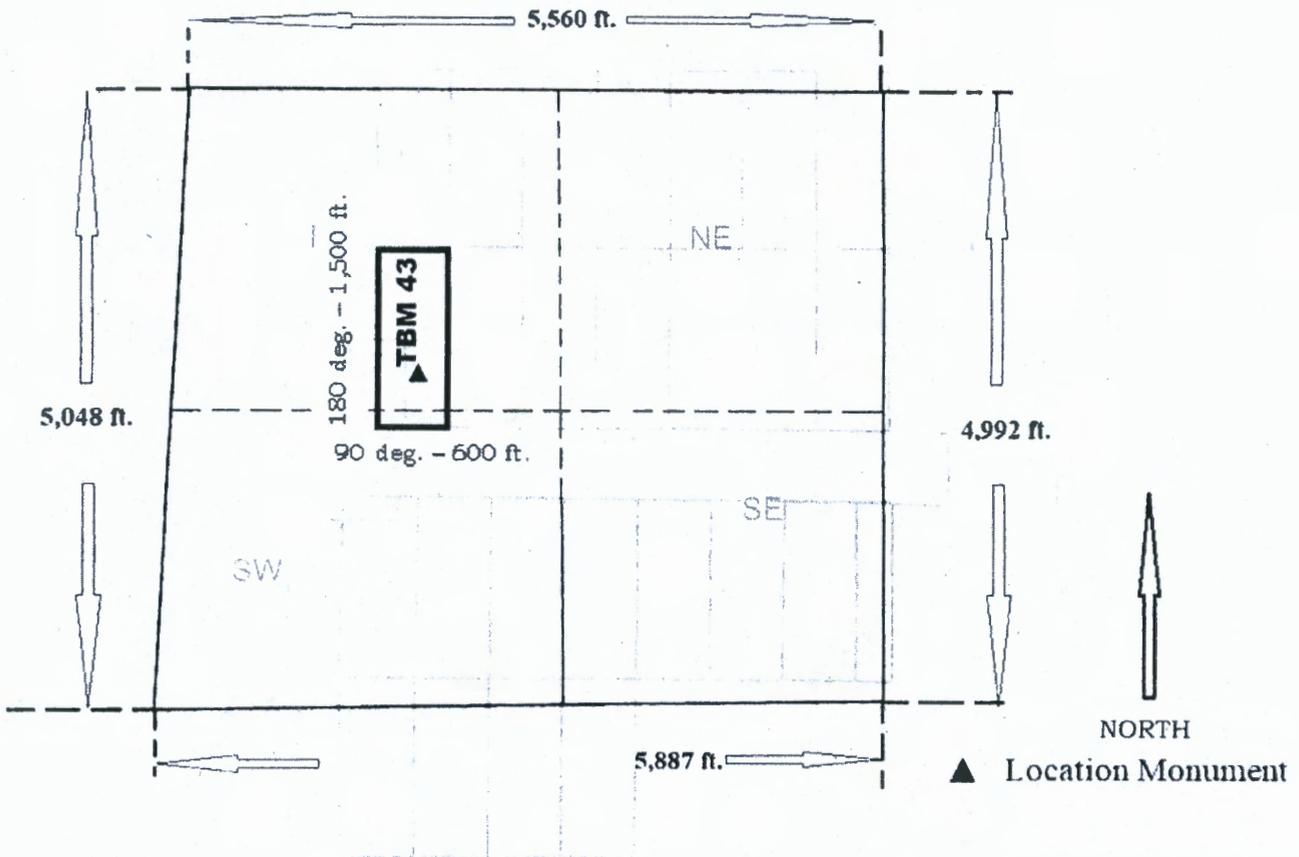
  
By Danny Sims, Agent for Locator  
3511 Camino del Rio South, Suite 403, San Diego, CA 92108



ANC461157

Mining Claim Map

Lode(x) Placer ( ) Millsite ( )



AMC461157

Scale: 1 inch = 1,500 feet

1. The above map depicts the TBM 43 mining claim, which is located in Section (s) 31, Township 23N, Range 17W, Gila and Salt River Base and Meridian, Mohave County, Arizona. Total claim acreage 20.66
2. The type of corner and location monuments used are as follows: 2 inch x 2 inch x 5 foot wood posts.
3. The bearings and distances in azimuth degrees and feet between claim corners are depicted on the map.

RECEIVED  
 BLM STATE OFFICE  
 PHOENIX, ARIZONA  
 2020 SEP 17 A 8:05

**FEE# 2020052465**

OFFICIAL RECORDS OF MOHAVE COUNTY  
KRISTI BLAIR, COUNTY RECORDER  
09/15/2020 08:47 AM Fee \$30.00  
PAGE: 1 of 2

**LOCATION NOTICE FOR LODE MINING CLAIM**

NOTICE IS HEREBY GIVEN that the TBM 44 lode mining claim has been located by Oro Golconda LLC, a Nevada limited liability company whose mailing address is 241 Ridge Street, Suite 210, Reno, Nevada 89501.

The general course of this claim is North-South and it is situated in

Mohave County, Arizona.

This claim is 1,500 feet in length and 600 feet in width. 20.66 total claim acreage. This claim runs from the location monument on which this location notice is posted on the centerline of the claim approximately 890 feet in a north direction to the north end line and 610 feet in a south direction to the south end line.

This claim is marked by six monuments, one at each corner and one at the center of each end line of the claim.

The location monument on which this notice is posted is situated within Section 31, Township 23N, Range 17W, Gila Salt River Base and Meridian, Arizona and this claim encompasses portions of the following quarter section(s), section(s), Township(s) and Range(s) NW ¼ and SW ¼ Sec. 31 T23N R17W Gila Salt River Base and Meridian, Arizona.

The locality of this claim with reference to some natural object or permanent monument and additional information (if any) concerning its locality are as follows: Location Monument is located 5,120 feet at a bearing of 235 degrees from the intersection of Sections 29, 30, 31 and 32 T23N R17W Gila Salt River Base and Meridian, Arizona. The above information is shown on the attached map.

The notice of location was posted on the claim and the claim was located on June 24, 2020.

Dated September 14, 2020

Oro Golconda LLC, Locator



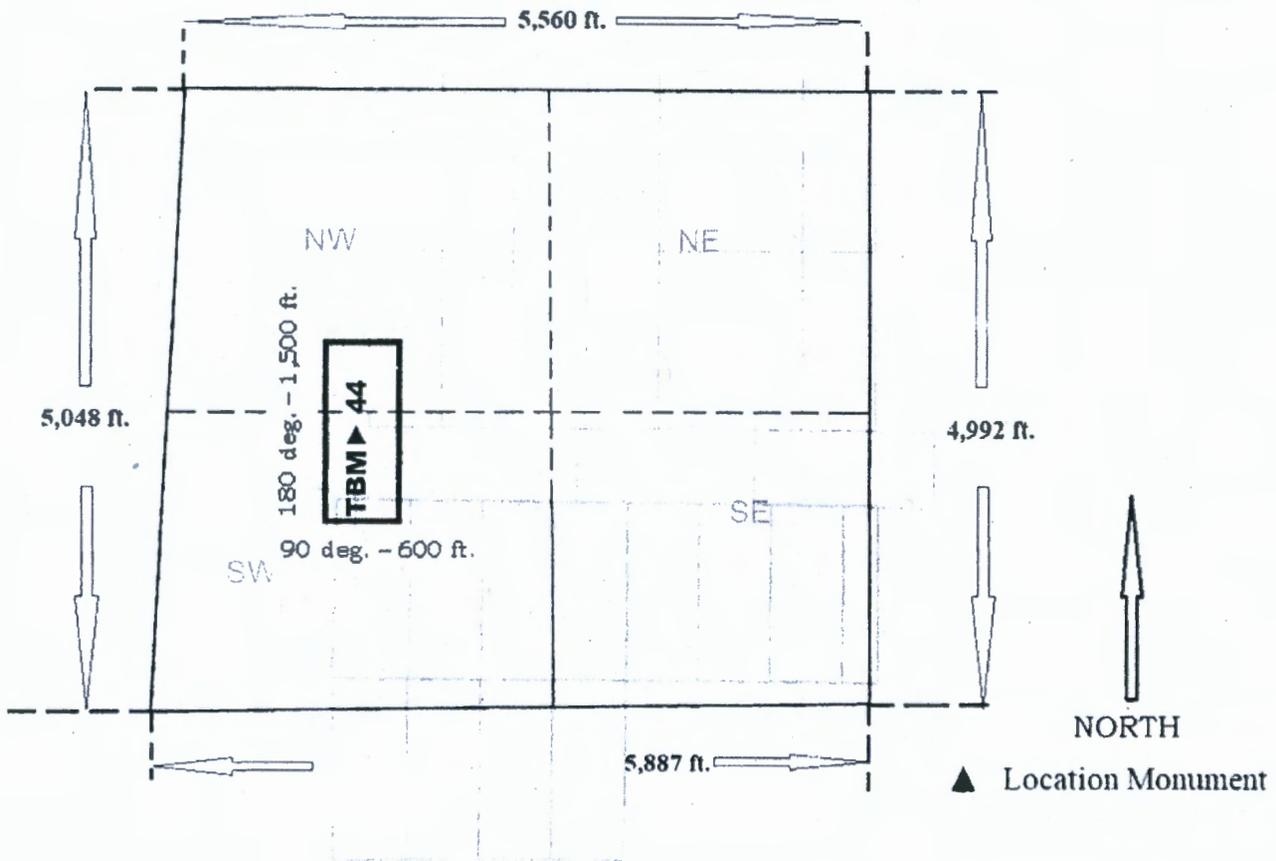
By Danny Sims, Agent for Locator  
3511 Camino del Rio South, Suite 403, San Diego, CA 92108

RECEIVED  
2020 SEP 17 A 8:05  
PHOENIX, ARIZONA

AMC461158

Mining Claim Map

Lode(x) Placer ( ) Millsite ( )



AMC 461158

Scale: 1 inch = 1,500 feet

1. The above map depicts the TBM 44 mining claim, which is located in Section (s) 31, Township 23N, Range 17W, Gila and Salt River Base and Meridian, Mohave County, Arizona. Total claim acreage 20.66
2. The type of corner and location monuments used are as follows: 2 inch x 2 inch x 5 foot wood posts.
3. The bearings and distances in azimuth degrees and feet between claim corners are depicted on the map.

RECEIVED  
 BLMAZ STATE OFFICE  
 2020 SEP 17 A 8:05  
 PHOENIX, ARIZONA

**FEE# 2020052466**

OFFICIAL RECORDS OF MOHAVE COUNTY  
KRISTI BLAIR, COUNTY RECORDER  
09/15/2020 08:47 AM Fee \$30.00  
PAGE: 1 of 2

**LOCATION NOTICE FOR LODE MINING CLAIM**

NOTICE IS HEREBY GIVEN that the TBM 45 lode mining claim has been located by Oro Golconda LLC, a Nevada limited liability company whose mailing address is 241 Ridge Street, Suite 210, Reno, Nevada 89501.

The general course of this claim is North-South and it is situated in

Mohave County, Arizona.

This claim is 1,500 feet in length and 600 feet in width. 20.66 total claim acreage. This claim runs from the location monument on which this location notice is posted on the centerline of the claim approximately 400 feet in a north direction to the north end line and 1,100 feet in a south direction to the south end line.

This claim is marked by six monuments, one at each corner and one at the center of each end line of the claim.

The location monument on which this notice is posted is situated within Section 31, Township 23N, Range 17W, Gila Salt River Base and Meridian, Arizona and this claim encompasses portions of the following quarter section(s), section(s), Township(s) and Range(s) SW ¼ Sec. 31 T23N R17W Gila Salt River Base and Meridian, Arizona.

The locality of this claim with reference to some natural object or permanent monument and additional information (if any) concerning its locality are as follows: Location Monument is located 5,850 feet at a bearing of 231 degrees from the intersection of Sections 29, 30, 31 and 32 T23N R17W Gila Salt River Base and Meridian, Arizona. The above information is shown on the attached map.

The notice of location was posted on the claim and the claim was located on June 20, 2020.

Dated September 14, 2020

Oro Golconda LLC, Locator

  
By Danny Sims, Agent for Locator

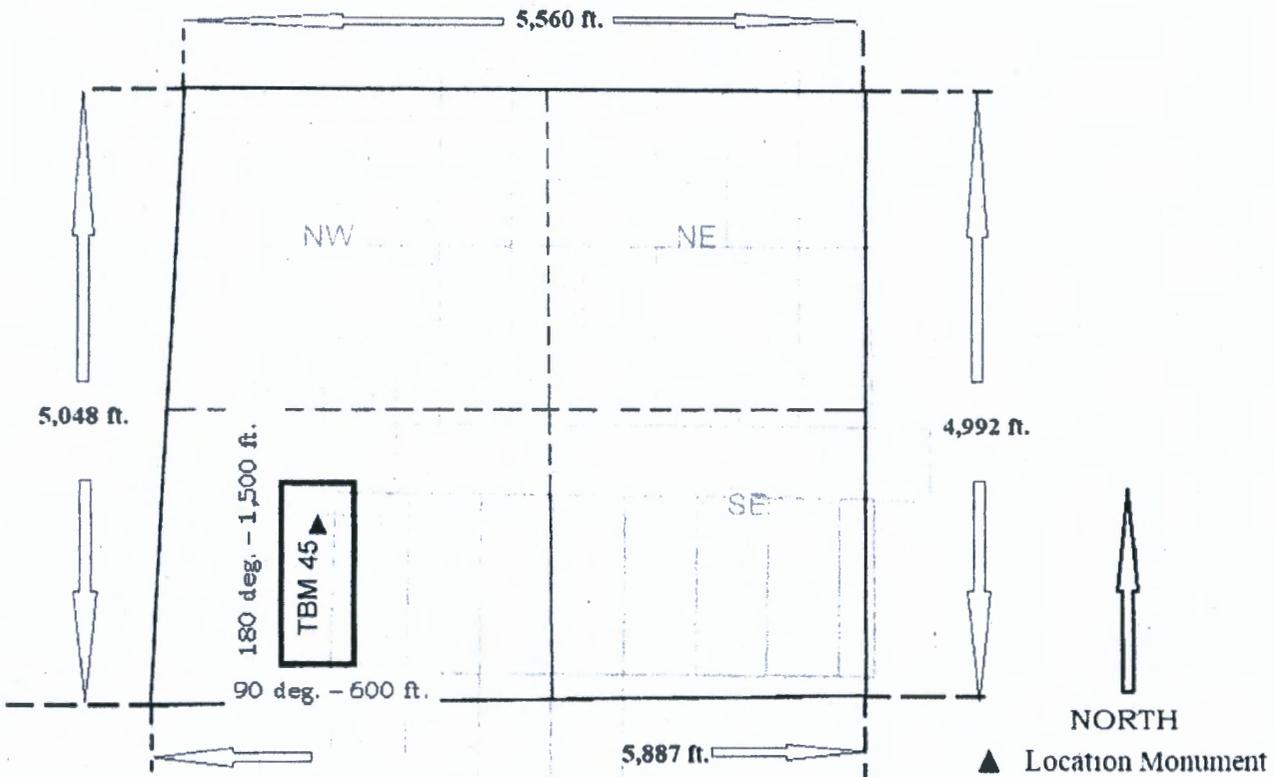
3511 Camino del Rio South, Suite 403, San Diego, CA 92108

RECEIVED  
DEPT. OF RECORDS & OFFICE  
2020 SEP 17 A 8:05  
PHOENIX, ARIZONA

AMC461159

Mining Claim Map

Lode(x) Placer ( ) Millsite ( )



AMC461159

Scale: 1 inch = 1,500 feet

1. The above map depicts the TBM 45 mining claim, which is located in Section (s) 31, Township 23N, Range 17W, Gila and Salt River Base and Meridian, Mohave County, Arizona. Total claim acreage 20.66
2. The type of corner and location monuments used are as follows: 2 inch x 2 inch x 5 foot wood posts.
3. The bearings and distances in azimuth degrees and feet between claim corners are depicted on the map.

RECEIVED  
BLM ARIZONA STATE OFFICE  
2020 SEP 17 A 8:05  
SHEPHERD, ARIZONA

**FEE# 2020052464**

OFFICIAL RECORDS OF MOHAVE COUNTY  
KRISTI BLAIR, COUNTY RECORDER  
09/15/2020 08:46 AM Fee \$30.00  
PAGE: 1 of 2

**LOCATION NOTICE FOR LODE MINING CLAIM**

NOTICE IS HEREBY GIVEN that the TBM 46 lode mining claim has been located by Oro Golconda LLC, a Nevada limited liability company whose mailing address is 241 Ridge Street, Suite 210, Reno, Nevada 89501.

The general course of this claim is East-West and it is situated in

Mohave County, Arizona.

This claim is 1,500 feet in length and 600 feet in width. 20.66 total claim acreage. This claim runs from the location monument on which this location notice is posted on the centerline of the claim approximately 505 feet in a east direction to the east end line and 995 feet in a west direction to the west end line.

This claim is marked by six monuments, one at each corner and one at the center of each end line of the claim.

The location monument on which this notice is posted is situated within Section 31, Township 23N, Range 17W, Gila Salt River Base and Meridian, Arizona and this claim encompasses portions of the following quarter section(s), section(s), Township(s) and Range(s) SW ¼ and SE ¼ Sec. 31 T23N R17W Gila Salt River Base and Meridian, Arizona.


The locality of this claim with reference to some natural object or permanent monument and additional information (if any) concerning its locality are as follows: Location Monument is located 4,610 feet at a bearing of 228 degrees from the intersection of Sections 29, 30, 31 and 32 T23N R17W Gila Salt River Base and Meridian, Arizona. The above information is shown on the attached map.

The notice of location was posted on the claim and the claim was located on June 24, 2020.

Dated September 14, 2020

Oro Golconda LLC, Locator

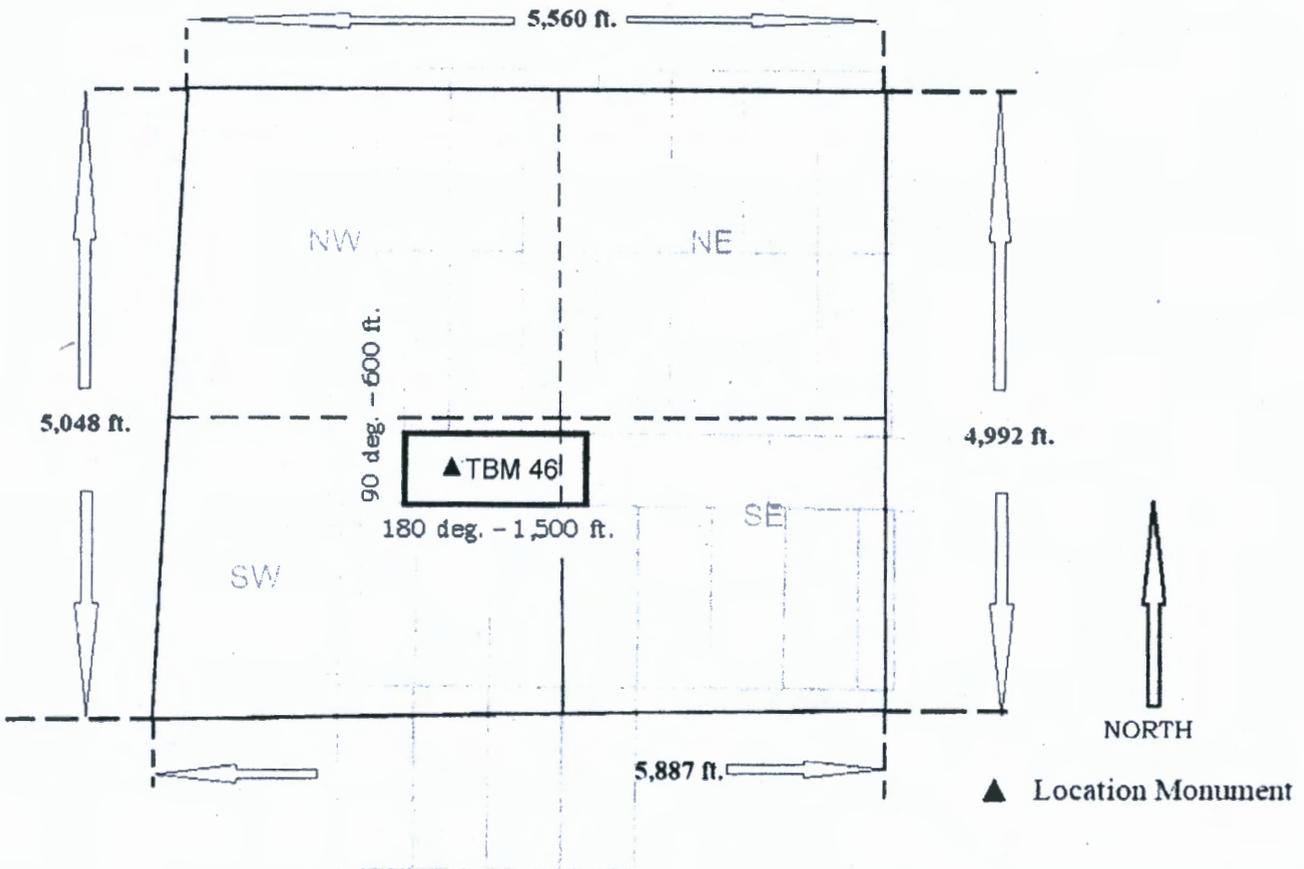
  
By Danny Sims, Agent for Locator  
3511 Camino del Rio South, Suite 403, San Diego, CA 92108



AMC461160

Mining Claim Map

Lode(x) Placer ( ) Millsite ( )



AMC461160

Scale: 1 inch = 1,500 feet

1. The above map depicts the TBM 46 mining claim, which is located in Section (s) 31, Township 23N, Range 17W, Gila and Salt River Base and Meridian, Mohave County, Arizona. Total claim acreage 89.66.
2. The type of corner and location monuments used are as follows: 2 inch x 2 inch x 5 foot wood posts.
3. The bearings and distances in azimuth degrees and feet between claim corners are depicted on the map.

RECEIVED  
 CLERK STATE OFFICE  
 2020 SEP 17 A 8:05  
 MOHAVE COUNTY, ARIZONA

**FEE# 2020052463**

OFFICIAL RECORDS OF MOHAVE COUNTY  
KRISTI BLAIR, COUNTY RECORDER  
09/15/2020 08:46 AM Fee \$30.00  
PAGE: 1 of 2

**LOCATION NOTICE FOR LODE MINING CLAIM**

NOTICE IS HEREBY GIVEN that the TBM 47 lode mining claim has been located by Oro Golconda LLC, a Nevada limited liability company whose mailing address is 241 Ridge Street, Suite 210, Reno, Nevada 89501.

The general course of this claim is East-West and it is situated in

Mohave County, Arizona.

This claim is 1,500 feet in length and 600 feet in width. 20.66 total claim acreage. This claim runs from the location monument on which this location notice is posted on the centerline of the claim approximately 550 feet in a east direction to the east end line and 910 feet in a west direction to the west end line.

This claim is marked by six monuments, one at each corner and one at the center of each end line of the claim.


The location monument on which this notice is posted is situated within Section 31, Township 23N, Range 17W, Gila Salt River Base and Meridian, Arizona and this claim encompasses portions of the following quarter section(s), section(s), Township(s) and Range(s) SE ¼ Sec. 31 T23N R17W Gila Salt River Base and Meridian, Arizona.


The locality of this claim with reference to some natural object or permanent monument and additional information (if any) concerning its locality are as follows: Location Monument is located 3,622 feet at a bearing of 212 degrees from the intersection of Sections 29, 30, 31 and 32 T23N R17W Gila Salt River Base and Meridian, Arizona. The above information is shown on the attached map.

The notice of location was posted on the claim and the claim was located on June 21, 2020.

Dated September 14, 2020

Oro Golconda LLC, Locator

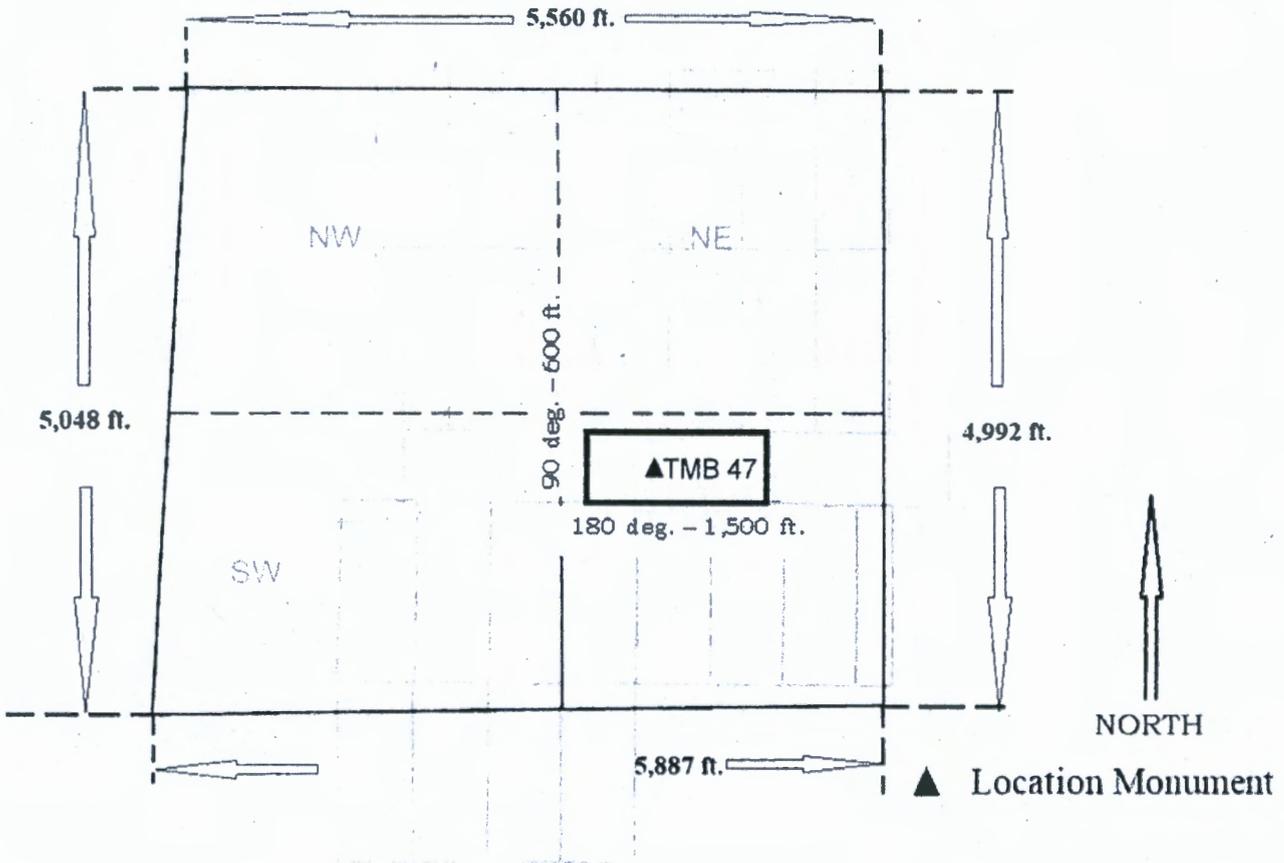
  
By Danny Sims, Agent for Locator  
3511 Camino del Rio South, Suite 403, San Diego, CA 92108



AMC461161

Mining Claim Map

Lode(x) Placer ( ) Millsite ( )



AMC461161

Scale: 1 inch = 1,500 feet

1. The above map depicts the TMB 47 mining claim, which is located in Section (s) 31, Township 23N, Range, 17W, Gila and Salt River Base and Meridian, Mohave County, Arizona. Total claim acreage 20.66
2. The type of corner and location monuments used are as follows: 2 inch x 2 inch x 5 foot wood posts
3. The bearings and distances in azimuth degrees and feet between claim corners are depicted on the map.

RECEIVED  
 BLM AZ STATE OFFICE  
 2020 SEP 17 A 8:05  
 PHOENIX, ARIZONA

**FEE# 2020052462**

OFFICIAL RECORDS OF MOHAVE COUNTY  
KRISTI BLAIR, COUNTY RECORDER  
09/15/2020 08:46 AM Fee \$30.00  
PAGE: 1 of 2

**LOCATION NOTICE FOR LODE MINING CLAIM**

NOTICE IS HEREBY GIVEN that the TBM 48 lode mining claim has been located by Oro Golconda LLC, a Nevada limited liability company whose mailing address is 241 Ridge Street, Suite 210, Reno, Nevada 89501.

The general course of this claim is East-West and it is situated in

Mohave County, Arizona.

This claim is 1,500 feet in length and 600 feet in width. 20.66 total claim acreage. This claim runs from the location monument on which this location notice is posted on the centerline of the claim approximately 770 feet in a east direction to the east end line and 730 feet in a west direction to the west end line.

This claim is marked by six monuments, one at each corner and one at the center of each end line of the claim.

The location monument on which this notice is posted is situated within Section 31, Township 23N, Range 17W, Gila Salt River Base and Meridian, Arizona and this claim encompasses portions of the following quarter section(s), section(s), Township(s) and Range(s) SE ¼ Sec. 31 T23N R17W Gila Salt River Base and Meridian, Arizona.


The locality of this claim with reference to some natural object or permanent monument and additional information (if any) concerning its locality are as follows: Location Monument is located 3,000 feet at a bearing of 184 degrees from the intersection of Sections 29, 30, 31 and 32 T23N R17W Gila Salt River Base and Meridian, Arizona. The above information is shown on the attached map.

The notice of location was posted on the claim and the claim was located on June 21, 2020.

Dated September 19, 2020

Oro Golconda LLC, Locator

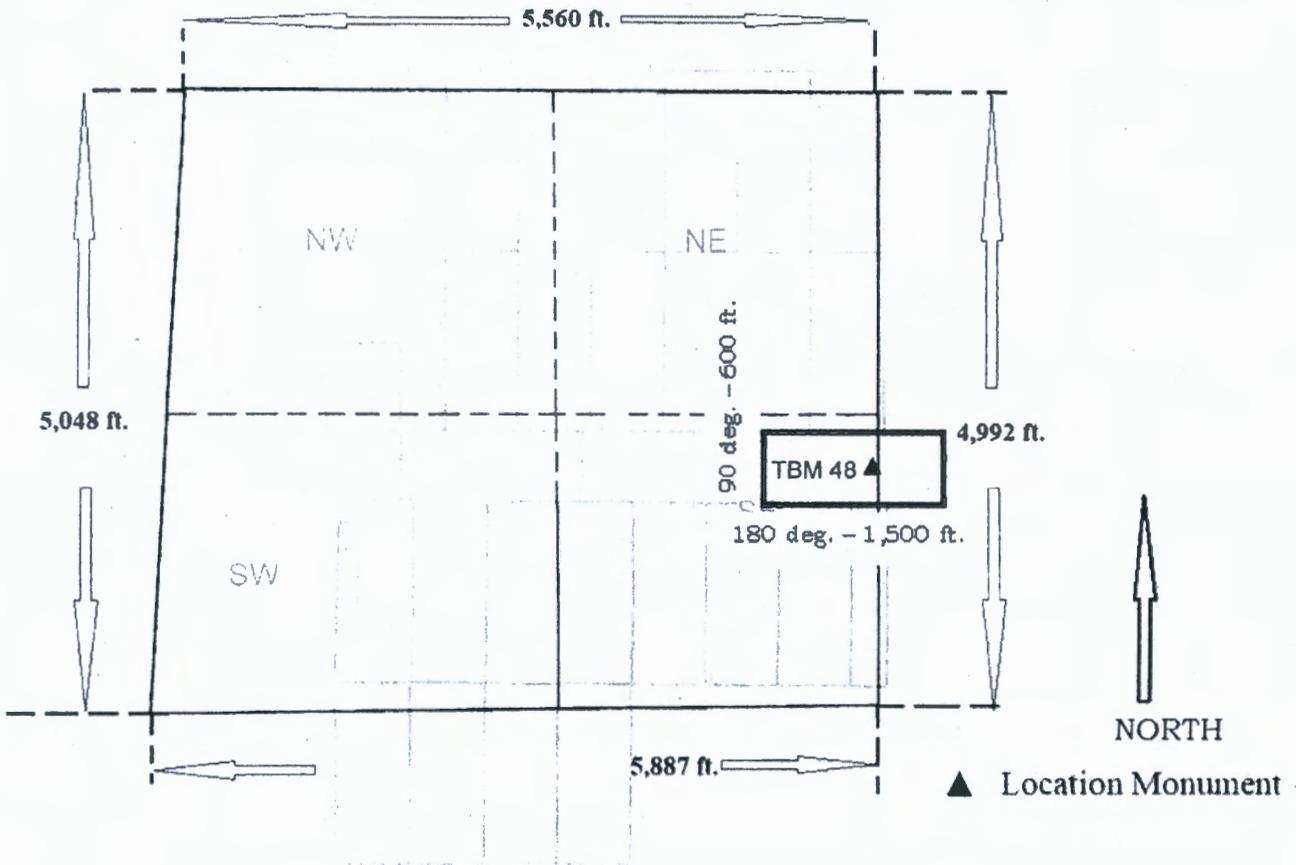
  
By Danny Sims, Agent for Locator  
3511 Camino del Rio South, Suite 403, San Diego, CA 92108



AMC461162

Mining Claim Map

Lode(x) Placer ( ) Millsite ( )



AMC461162

Scale: 1 inch = 1,500 feet

1. The above map depicts the TBM 48 mining claim, which is located in Section (s) 31, Township 23N, Range 17W, Gila and Salt River Base and Meridian, Mohave County, Arizona. Total claim acreage 20.66
2. The type of corner and location monuments used are as follows: 2 inch x 2 inch x 5 foot wood posts.
3. The bearings and distances in azimuth degrees and feet between claim corners are depicted on the map.

RECEIVED  
 ELMHART STATE OFFICE  
 2020 SEP 17 A 8:06  
 PHOENIX, ARIZONA

Date and Time Run:  
9/28/2020 10:35:26 AM

Page 1 of 1

DEPARTMENT OF THE INTERIOR  
BUREAU OF LAND MANAGEMENT  
Case Recordation

**Geographic Report with Land**

Disposition is equal to **AUTHORIZED , CANCELLED , EXPIRED , PENDING , REJECTED , RELINQUISHED ,  
WITHDRAWN**

**and Meridian Township Range Section is equal to 14 0230N 0170W 029**

**and Admin State is equal to AZ**

NO WARRANTY IS MADE BY BLM  
FOR USE OF THE DATA FOR  
PURPOSES NOT INTENDED BY BLM

DEPARTMENT OF THE INTERIOR  
BUREAU OF LAND MANAGEMENT  
Case Recordation  
Geographic Report with Land

Admin State: AZ  
Geo State: AZ  
Serial Number: AZA 022625PT

Total Case Acres: 3,999.090

Casetype	Case Disp	Mer	Twp	Rng	Sec	Sur Type	Sur Nr	Suf	Subdivision	Pending Action
220100	AUTHORIZED	14	0230N	0170W	029	ALIQ			SENE:	

Date and Time Run:  
9/28/2020 10:35:26 AM

Page 1 of 1

DEPARTMENT OF THE INTERIOR  
BUREAU OF LAND MANAGEMENT  
Case Recordation

**Geographic Report with Land**

Disposition is equal to **AUTHORIZED , CANCELLED , EXPIRED , PENDING , REJECTED , RELINQUISHED ,  
WITHDRAWN**

**and Meridian Township Range Section is equal to 14 0230N 0170W 030**

**and Admin State is equal to AZ**

NO WARRANTY IS MADE BY BLM  
FOR USE OF THE DATA FOR  
PURPOSES NOT INTENDED BY BLM

DEPARTMENT OF THE INTERIOR  
BUREAU OF LAND MANAGEMENT  
Case Recordation  
Geographic Report with Land

Admin State: AZ  
Geo State: AZ  
Serial Number: AZA 035618

Total Case Acres: 423.000

CaseType	Case Disp	Mer	Twp	Rng	Sec	Sur Type	Sur Nr	Suf	Subdivision	Pending Action
380910	AUTHORIZED	14	0230N	0170W	030	ALIQ			E2;	

Date and Time Run:  
9/28/2020 10:35:26 AM

Page 1 of 1

DEPARTMENT OF THE INTERIOR  
BUREAU OF LAND MANAGEMENT  
Case Recordation

**Geographic Report with Land**

Disposition is equal to **AUTHORIZED , CANCELLED , EXPIRED , PENDING , REJECTED , RELINQUISHED ,  
WITHDRAWN**

**and Meridian Township Range Section is equal to 14 0230N 0170W 031**

**and Admin State is equal to AZ**

NO WARRANTY IS MADE BY BLM  
FOR USE OF THE DATA FOR  
PURPOSES NOT INTENDED BY BLM

DEPARTMENT OF THE INTERIOR  
BUREAU OF LAND MANAGEMENT  
Case Recordation  
Geographic Report with Land

Admin State: AZ  
Geo State: AZ  
Serial Number: AZA 035618

Total Case Acres: 423.000

Casetype	Case Disp	Mer	Twp	Rng	Sec	Sur Type	Sur Nr	Suf	Subdivision	Pending Action
380010	AUTHORIZED	14	0230N	0170W	031	ALIQ			W?	

LR2K Home

CR-24



# LR2000 Internal

## CR Geographic Report with Land

**Download User Guide (pdf)**

**Purpose:** This report produces a geographic listing of case information based on retrieval by Meridian/Township/Range. This report format will display the case type, case disposition, meridian, township, range, section, survey type, survey number, surface management agency, pending actions, serial number, and total case acres.

To refresh the query, do a **Ctrl-R**. It resets the page and clears any criteria fields that may have entries.



### No Results

The specified criteria didn't result in any data. This is often caused by applying filters and/or selection steps that are too restrictive or that contain incorrect values. Please check your analysis filters and selection steps, and try again. The filters or selection steps currently being applied are shown below.

#### Filters

Disposition is equal to **AUTHORIZED, CANCELLED, EXPIRED, PENDING, REJECTED, RELINQUISHED, WITHDRAWN**  
and Meridian Township Range Section is equal to **14 0230N 0170W 032**  
and Admin State is equal to **AZ**

[Return - Refresh](#)

Date and Time Run:  
9/28/2020 10:35:26 AM

Page 1 of 1

DEPARTMENT OF THE INTERIOR  
BUREAU OF LAND MANAGEMENT  
Case Recordation

**Geographic Report with Land**

Disposition is equal to **AUTHORIZED , CANCELLED , EXPIRED , PENDING , REJECTED , RELINQUISHED ,  
WITHDRAWN**

**and Meridian Township Range Section is equal to 14 0220N 0170W 005**

**and Admin State is equal to AZ**

NO WARRANTY IS MADE BY BLM  
FOR USE OF THE DATA FOR  
PURPOSES NOT INTENDED BY BLM

DEPARTMENT OF THE INTERIOR  
BUREAU OF LAND MANAGEMENT  
Case Recordation  
Geographic Report with Links

Admin State: AZ  
Geo State: AZ  
Serial Number: AZPHX 0034352

Total Case Acres: 342.470

Case Type	Case Disp	Mer	Twp	Rng	Sec	Sur Type	Sur Nr	Suf	Subdivision	Pending Action
285003	AUTHORIZED	14	0220N	0170W	005	LOTS			20,20,29,31,32	

**Date and Time Run:**  
9/28/2020 10:35:26 AM

Page 1 of 1

**DEPARTMENT OF THE INTERIOR  
BUREAU OF LAND MANAGEMENT  
Case Recordation**

**Geographic Report with Land**

Disposition is equal to **AUTHORIZED** , **CANCELLED** , **EXPIRED** , **PENDING** , **REJECTED** , **RELINQUISHED** ,  
**WITHDRAWN**

**and Meridian Township Range Section is equal to 14 0220N 0170W 006**

**and Admin State is equal to AZ**

**NO WARRANTY IS MADE BY BLM  
FOR USE OF THE DATA FOR  
PURPOSES NOT INTENDED BY BLM**

DEPARTMENT OF THE INTERIOR  
BUREAU OF LAND MANAGEMENT  
Case Recordation  
Geographic Report with Land

Admin State: AZ  
Geo State: AZ  
Serial Number: AZA 037040

Total Case Acres: 38.566

Casetype	Case Disp	Mer	Twp	Rng	Sec	Sur Type	Sur Nr	Suf	Subdivision	Pending Action
281001	AUTHORIZED	14	0220N	0170W	006	LOTS			15,23,24,25;	

Admin State: AZ  
Geo State: AZ  
Serial Number: AZPHX 0034352

Total Case Acres: 342.470

Casetype	Case Disp	Mer	Twp	Rng	Sec	Sur Type	Sur Nr	Suf	Subdivision	Pending Action
285003	AUTHORIZED	14	0220N	0170W	006	LOTS			14,15,21-24,26;	

DEPARTMENT OF THE INTERIOR  
BUREAU OF LAND MANAGEMENT  
Case Recordation

**Geographic Report with Land**

Disposition is equal to **AUTHORIZED , CANCELLED , EXPIRED , PENDING , REJECTED , RELINQUISHED ,  
WITHDRAWN**

and Meridian Township Range Section is equal to **14 0220N 0170W 007**

and Admin State is equal to **AZ**

DEPARTMENT OF THE INTERIOR  
BUREAU OF LAND MANAGEMENT  
Case Recordation  
Geographic Report with Land

Admin State: AZ  
Geo State: AZ  
Serial Number: AZPHX 0034352

Total Case Acres: 342.470

CaseType	Case Disp	Mer	Twp	Rng	Sec	Sur Type	Sur Nr	Suf	Subdivision	Pending Action
285003	AUTHORIZED	14	0220N	0170W	007	LOTS			16, 17, 21, 22, 27, 28, 31	

DEPARTMENT OF THE INTERIOR  
BUREAU OF LAND MANAGEMENT  
Case Recordation

**Geographic Report with Land**

Disposition is equal to **AUTHORIZED , CANCELLED , EXPIRED , PENDING , REJECTED , RELINQUISHED ,  
WITHDRAWN**

**and Meridian Township Range Section is equal to 14 0220N 0170W 008**

**and Admin State is equal to AZ**

DEPARTMENT OF THE INTERIOR  
BUREAU OF LAND MANAGEMENT  
Case Recordation  
Geographic Report with Land

Admin State: AZ  
Geo State: AZ  
Serial Number: AZA 035145

Total Case Acres: 0.002

CaseType	Case Disp	Mer	Twp	Rng	Sec	Sur Type	Sur Nr	Suf	Subdivision	Pending Action
289001	AUTHORIZED	14	0220N	0170W	008	MNR			SWNESE;	









Align top of FedEx Shipping Label or ASTRA Label here.

ORIGIN ID:RNOA (775) 786-9494  
KATHY MIYOSHI  
ERWIN & THOMPSON LLP  
241 RIDGE STREET, STE 210


SHIP DATE: 14SEP20  
ACTWGT: 2.50 LB MAN  
CAD: 0672833/CAFE3313

RENO, NV 89501  
UNITED STATES US

BILL SENDER

TO BUREAU OF LAND MANAGEMENT  
MINING CLAIMS  
ONE NORTH CENTRAL AVE  
SUITE 800 (8TH FLOOR)  
PHOENIX AZ 850044427  
(602) 417-9200  
REF: 36309.002

5660615450042



FedEx  
TRK# 7308 6834 3983  
0201

WED - 16 SEP 10:30A  
PRIORITY OVERNIGHT

WP ZSYA

85004  
AZ-US PHX

97-43-000000 Exp 08/21



Shipments only.

2. Place label in shipping pouch and affix it to your shipment.

NC

3830341 09/15 56716/1545/3766



Large

PHOENIX, ARIZONA  
2020 SEP 17 A 8:14

RECEIVED

Align bottom of Airbill Pouch or Peel and Stick Airbill here.

Customer: This service area is provided for  
and commensurate

12-58 05/12/05 1

**Fe**de**Ex**

Express<sup>®</sup>

*The*